



MINISTRY OF ROADS & HIGHWAYS

COMPLETED ROAD PROJECTS JANUARY 2017 – DECEMBER 2022





MESSAGE ON THE STATE OF THE NATION

DELIVERED BY

H.E. NANA ADDO DANKWA AKUFO-ADDO, PRESIDENT OF THE REPUBLIC

ON

8TH MARCH, 2023



2

4

6

12

198 BZ3 1987 BT6 ZB6 LB6 LB6 LB6 1968 BB6 1984 B54 FB6

- SUMMARY OF COMPLETED PROJECTS BY REGION 7.
- SUMMARY OF COMPLETED PROJECTS BY ACTIVITY 6.
- **INTERCHANGE CONSTRUCTION (2009 2016 VS 2017 2022)** ------8 5.
- **REGIONAL NETWORK DISTRIBUTION** 4
- COMPARISON(2009–2016 VS 2017–2022)-PERIODIC MTCE. 3.
- NETWORK INVENTORY (2017 VS 2022) 2.
- **1. FOREWORD BY THE MINISTER OF ROADS & HIGHWAYS**

TABLE OF CONTENTS

TABLE OF CONTENTS (CONT.)

7. DETAILS OF COMPLETED PROJECTS BY REGION ------

<u>REGION</u>	<u>Page No.</u>	<u>REGION</u>	<u>Page No.</u>
Ahafo	14-18	Northern	165 -181
Ashanti	19 - 50	Oti	182 - 186
Bono	51 - 57	Savanna	187 – 193
Bono East	58 - 61	Upper East	194 – 200
Central	62 - 74	Upper West	201 – 206
Eastern	75 - 87	Volta	207 – 213
Greater Accra	88 – 159	Western	214 - 227
North East	160 - 164	Western North	228 - 231



14 - 231

FOREWORD BY THE MINISTER OF ROADS & HIGHWAYS

- 1. The Ministry of Roads and Highways, through its oversight responsibility, maintained focus on routine and periodic maintenance activities, minor and major rehabilitation as well as upgrading works on the paved and unpaved network.
- 2. Prior to HE President Nana Addo Dankwa Akufo-Addo coming into office on January 7, 2017, the country had a total road network of 78,402km, of which 23% was paved and 77% was unpaved. At the end of 2016, only 39% of the road network was in good condition, 32% in fair condition and 29% was in poor state.
- 3. The road network as inventoried today is estimated at 94,203km, with 27% paved and 73% unpaved. We have therefore increased the stock of our paved roads despite the expansion in the network size. The interventions over the last (Six) 6 years have led to a marked improvement of Ghana's road network to 44% good, 34% fair and 22% poor, that is, a 7% reduction in the proportion of roads in poor condition.
- 4. Between 2009 and 2016; only Five (5) interchanges/overpasses were constructed and completed in this country. In the last (Six) 6 years, we have completed and added (Six) 6 more. On top of that, (Seven) 7 additional new interchanges are currently under construction. These are namely, Nungua, Adjiringanor, PTC in Takoradi, Flower Pot, Kpong Barrier, Savanna, Dawhenya, Prampram and Obetsebi Lamptey Phase 2. These, together with others are scheduled for completion before the end of 2024. This will mean that HE Nana Addo Dankwa Akufo-Addo will have added more interchanges during his tenure than all other administrations before 2017.
- 5. The work done by the Akufo-Addo administration nationwide to facilitate road travel has indeed been phenomenal. At the end of 2016, only 135km (27%) of the Asikuma Junction to Gbintri section

of the Eastern Corridor Road was in good condition. As at the end of 2022, 366km (74%) of the section had been improved from poor to good state. This has significantly impacted positively on the movement of goods and people along that critical corridor, particularly for farm produce.

- 6. In the President's message on the state of the nation in 2022, last year, he indicated that his Government had completed 10,875km of roads around the country. Owing to the investments in the road sector, an additional 1,100km have been completed since then bringing the total length of completed roads to 11,975km. In addition, Thirty-Three (33) bridges have also been completed around the country.
- 7. Major highlights include 1,807km of asphalt overlays, 615km of construction and 1,818km of upgrading have been undertaken on the road network whilst 6,094km of gravelling/regravelling works have been undertaken on the unpaved network.
- 8. In addition to the completed road works as indicated, 2,419 projects have been committed for execution nationwide. We will ensure the realization of the objectives of these projects.
- 9. My Ministry, upon the directive from the President, is glad to present to Members of Parliament evidence of roads completed nationwide under President Akufo-Addo. Uncompleted roads have been excluded. It is our solemn hope that this catalogue of evidence will go a long way in responding to questions about what public funds have been spent on.

Thank you.

HON KWASI AMOAKO -ATTAH MEMBER OF PARLIAMENT, ATIWA WEST, MINISTER OF ROADS & HIGHWAYS.

1. NETWORK INVENTORY (2017 VS 2022)



MINISTRY OF ROADS & HIGHWAYS NETWORK INVENTORY (2017 VS 2022)

DESCRIPTION		2017	2022		
DESCRIPTION	LENGTH (KM)	LENGTH (KM)			
Network Size	Network Size				
	Trunk	14,583	14,948 *		
Length of Road by Road Class	Feeder	48,357	50,775 *		
	Urban	15,462	28,480 *		
Percentage Paved		23%	27%		
Percentage Unpaved		77%	73%		
	Good	39%	44%		
Road Condition Mix	Fair	32%	34%		
	Poor	29%	22%		

*Provisional Data - Validation Exercise Ongoing

2. COMPARISON (2009 – 2016 VS 2017 – 2022) – PERIODIC MAINTENANCE



MINISTRY OF ROADS & HIGHWAYS COMPARISION (2009 - 2016 VS 2017 - 2022) - Periodic Maintenance

AGENCY	2009 - 2016	2017 - 2022
AGENCY	LENGTH (KM)	LENGTH (KM)
GHANA HIGHWAY AUTHORITY	581.00	1,505.72
DEPARTMENT OF FEEDER ROADS	1,613.00	7,112.17
DEPARTMENT OF URBAN ROADS	2,442.00	3,357.08
TOTAL	4,636.00	11,974.96

3. REGIONAL NETWORK DISTRIBUTION



DECION		TRUNK			FEEDER		URBAN			NATIONAL		
REGION	PAVED	UNPAVED	TOTAL	PAVED	UNPAVED	TOTAL	PAVED	UNPAVED	TOTAL	PAVED	UNPAVED	TOTAL
Ashanti	1,380.98	335.76	1,716.74	1,255.33	5,763.04	7,018.37	1,896.91	2,338.90	4,235.81	4,533.22	8,437.70	12,970.91
Brong Ahafo	1,291.59	747.32	2,038.91	608.48	8,301.21	8,909.69	871.97	1,224.85	2,096.81	2,772.04	10,273.38	13,045.42
Central	864.00	373.55	1,237.55	706.52	2,992.59	3,699.11	745.76	1,357.02	2,102.79	2,316.28	4,723.16	7,039.45
Eastern	1,049.06	459.25	1,508.32	975.51	4,067.17	5,042.68	481.54	511.18	992.72	2,506.12	5,037.60	7,543.72
Greater Accra	409.65	26.63	436.29	242.36	1,303.67	1,546.03	4,620.86	8,573.46	13,194.32	5,272.87	9,903.76	15,176.64
Northern	1,096.49	1,971.09	3,067.58	161.10	6,326.40	6,487.50	676.50	482.46	1,158.95	1,934.09	8,779.94	10,714.04
Upper East	246.99	424.99	671.98	71.56	3,589.78	3,661.34	231.82	680.47	912.29	550.37	4,695.25	5,245.61
Upper West	301.92	865.92	1,167.84	405.41	3,329.92	3,735.33	256.67	289.57	546.24	964.00	4,485.41	5,449.41
Volta	1,229.36	73.98	1,303.34	938.26	3,348.84	4,287.10	471.30	666.92	1,138.22	2,638.93	4,089.74	6,728.67
Western	1,020.48	778.97	1,799.45	789.05	5,598.97	6,388.02	806.07	1,295.77	2,101.84	2,615.60	7,673.71	10,289.31
Total	8,890.53	6,057.47	14,948.00	6,153.59	44,621.58	50,775.17	11,059.40	17,420.60	28,480.00	26,103.52	68,099.65	94,203.17

MINISTRY OF ROADS & HIGHWAYS 2022 NATIONAL DISTRIBUTION OF ROAD NETWORK BY REGIONS

**Data Validation for Network Distribution for the 16 Regions Ongoing

4. INTERCHANGE CONSTRUCTION (2009 – 2016 VS 2017 – 2022)



INTERCHANGE CONSTRUCTION (2009 - 2016 VS 2017 - 2022)

2009-2016	2017-2022
Kwame Nkrumah Circle	Pokuase Interchange (Completed)
Ring Road Flyover	Tema Motorway Interchange – Ph.1 (Completed)
Kasoa Interchange	Obetesbi Interchange Ph.1 (Completed)
Giffard Road	Tamale Interchange (Completed)
Airport Hills	East Legon Underpass (Completed)
	Suhum Interchange (Completed)
	Nungua Interchange (Ongoing)
	Adjiringanor (Ongoing)
	PTC Interchange- Sinohydro (Ongoing)
	Flowerpot (Ongoing)
	Kpong Barrier, Dawhenya, Prampram & Savannah Interchanges (Ongoing)
	Obetsebi Lamptey Interchange Ph.2 (Ongoing)



5. SUMMARY OF COMPLETED PROJECTS BY ACTIVITY



MINISTRY OF ROADS & HIGHWAYS SUMMARY OF COMPLETED PROJECTS BY ACTIVITY (JANUARY 2017 - DECEMBER 2022)

ACTIVITY	LENGTH (KM)
Asphalt Overlay	1,807.72
Bridge	33No.
Construction	615.82
Gravelling/Regravelling	6,094.50
Interchange	5No.
Partial Reconstruction	163.56
Reconstruction	186.40
Rehabilitation	1,187.11
Resealing	101.02
Upgrading/Surfacing	1,818.84
Grand Total	11,974.96

6. SUMMARY OF COMPLETED PROJECTS BY REGION



Page 12 of 231

MINISTRY OF ROADS AND HIGHWAYS

RANKING	REGION	LENGTH (KM)	NO. OF BRIDGES	NO. OF INTERCHANGES
1	Ahafo	373.70		
2	Ashanti	1,877.03	1	
3	Bono	447.63		
4	Bono East	545.80		
5	Central	837.64	11	
6	Eastern	1,109.10	2	1
7	Greater Accra	1,667.30	3	3
8	North East	444.64		
9	Northern	1,263.78	3	1
10	Oti	455.40		
11	Savanna	433.49		
12	Upper East	624.97	5	
13	Upper West	394.57	2	
14	Volta	467.15	6	
15	Western	692.16		
16 Western North		340.60		
Gran	d Total	11,974.96	33	5

SUMMARY OF COMPLETED ROAD PROJECTS BY REGION (JANUARY 2017 - DECEMBER 2022)

7. DETAILS OF COMPLETED PROJECTS BY REGIONS



AHAFO REGION



SURFACING OF DADIESOBA – TWABIDI ROAD - AhR



MINISTRY OF ROADS & HIGHWAYS

DETAILS OF COMPLETED PROJECTS BY REGIONS (JANUARY 2017 - DECEMBER 2022)

REGION/ACTIVITY	LENGTH (KM)
Ahafo	373.70
Gravelling/Regravelling	304.00
Upgrading/Surfacing	69.70

#	REGION	AGENCY	ACTIVITY	PROJECT DESCRIPTION	LENGTH (KM)	STATUS
1	Ahafo	Various	Gravelling/Regravelling	Various	304.00	Completed
2	Ahafo	DFR	Upgrading/Surfacing	Bituminous Surfacing Of Dadiesoaba- Twabidi Feeder Road	10.20	Completed
3	Ahafo	DUR	Upgrading/Surfacing	Selected Roads in Mim	5.00	Substantially Completed
4	Ahafo	DUR	Upgrading/Surfacing	Selected Roads in Bechem	2.00	Substantially Completed
5	Ahafo	GHA	Upgrading/Surfacing	Akrodie - Sayereso	20.00	Substantially Completed
6	Ahafo	DFR	Upgrading/Surfacing	Dadiesoba - Esiankyim - Manhyia	17.50	Completed
7	Ahafo	DFR	Upgrading/Surfacing	Upgrading of Dodowa - Kwafo No.2 Feeder Road	15.00	Completed
	Ahafo Total				373.70	

ASHANTI REGION



REHABILITATION OF 100KM IN KUMASI - CONTRACTA



Page 20 of 231

UPGRADING OF ASANKARE - KROFA - JUANSA ROAD (28.5KM) AND KROFA -BRANTUOKROM - MAGYEDA ROAD (20.5KM)



Page 21 of 231

UPGRADING OF MAMPONG – KOFIASE ROAD (KM 0.0-14.0)





MINISTRY OF ROADS & HIGHWAYS

REGION/ACTIVITY	LENGTH (KM)
Ashanti	1,877.03
Asphalt Overlay	371.86
Bridge	1No.
Construction	18.50
Gravelling/Regravelling	540.58
Partial Reconstruction	2.75
Reconstruction	30.00
Rehabilitation	331.34
Upgrading/Surfacing	582.00

DETAILS OF COMPLETED PROJECTS BY REGIONS (JANUARY 2017 - DECEMBER 2022)

#	REGION	AGENCY	ACTIVITY	PROJECT DESCRIPTION	LENGTH (KM)	STATUS
8	Ashanti	DFR	Asphalt Overlay	Agric Nzema - Kromoase etc	6.00	Completed
9	Ashanti	DFR	Asphalt Overlay	Ahodwo jn - Ahodwo	3.25	Completed
10	Ashanti	DUR	Asphalt Overlay	Asphaltic Overlay of Selected Roads In the Ashanti Region	343.91	Completed
11	Ashanti	DFR	Asphalt Overlay	Decehemuoso Area Roads 2	4.60	Completed
12	Ashanti	DFR	Asphalt Overlay	Dechemuoso Area Rods 1	8.60	Completed
13	Ashanti	DFR	Asphalt Overlay	Trede jn - Mpatasie	5.50	Completed
14	Ashanti	GHA	Construction	Construction (Dualization) of Dompoase Junction – Aputuogya Section of Kumasi – Kuntenase Road (8.87km) including critical access roads (8.85km)	6.00	Completed
15	Ashanti	DUR	Construction	Kumasi Roads and Drainage Extension Project (Lake Road)	3.50	Substantially Completed
16	Ashanti	DUR	Construction	Reconstruction of the Sunyani Road in Kumasi	9.00	Completed
17	Ashanti	Various	Gravelling/Regravelling	Various	540.58	Completed

#	REGION	AGENCY	ACTIVITY	PROJECT DESCRIPTION	LENGTH (KM)	STATUS
18	Ashanti	DUR	Partial Reconstruction	Partial Recon. Of Tunsuom And Daaho Town Roads	2.75	Completed
19	Ashanti	GHA	Reconstruction	Anwiankwanta - Obuasi	30.00	Completed
20	Ashanti	DFR	Rehabilitation	Ahodwo-Trede Phase 1	19.00	Completed
21	Ashanti	DFR	Rehabilitation	Antwi Agyeikrom - Debra Camp & others	80.50	Completed
22	Ashanti	DFR	Rehabilitation	Menang Jn-Menang-Dotom	15.00	Completed
23	Ashanti	DUR	Rehabilitation	Minor Rehabilitation Of Kwamo And Fumesua Town Roads, Kumasi (2.00Km)	2.00	Completed
24	Ashanti	DUR	Rehabilitation	Minor Rehabilitation Of Abompeh By-Pass In Obuasi, Ph 1	2.20	Completed
25	Ashanti	DUR	Rehabilitation	Rehab. Of Bekwai Asanso Rd	9.30	Completed
26	Ashanti	DUR	Rehabilitation	Rehab. Of Selected Roads In Effiduase	5.20	Completed
27	Ashanti	DUR	Rehabilitation	Rehabilitation And Auxiliary Infrastructures Of Kumasi Inner Ring Road And Adjacent Streets Project	100.00	Completed

#	REGION	AGENCY	ACTIVITY	PROJECT DESCRIPTION	LENGTH (KM)	STATUS
28	Ashanti	DUR	Rehabilitation	Rehabilitation Of Kotoko Secretariat Area Roads And Sweet Garden Roads, Kumasi (2.3Km)	2.34	Completed
29	Ashanti	DUR	Rehabilitation	Rehabilitation Of Serwaa Akra And Kwaso Area Roads	13.00	Completed
30	Ashanti	DFR	Rehabilitation	Sepaase - Hiawa - Besease 1	9.00	Completed
31	Ashanti	DFR	Rehabilitation	Sepaase - Hiawa - Besease 2	6.00	Completed
32	Ashanti	DFR	Rehabilitation	Atonsu - Dida	8.10	Completed
33	Ashanti	DFR	Rehabilitation	Behenase - Atwinakrom	5.60	Completed
34	Ashanti	DFR	Upgrading/Surfacing	Adugyama - Fufuo	10.00	Completed
35	Ashanti	DFR	Upgrading/Surfacing	Ahenkro - Boamang	11.00	Completed
36	Ashanti	DFR	Upgrading/Surfacing	Ahodwo-Trede Phase 2	13.00	Completed
37	Ashanti	DFR	Upgrading/Surfacing	Akronwi - Esaase	3.00	Completed

#	REGION	AGENCY	ACTIVITY	PROJECT DESCRIPTION	LENGTH (KM)	STATUS
38	Ashanti	DFR	Upgrading/Surfacing	Anyinasuso - Anhwerekrom 1	9.00	Completed
39	Ashanti	DFR	Upgrading/Surfacing	Anyinasuso - Anhwerekrom 2	8.00	Completed
40	Ashanti	DFR	Upgrading/Surfacing	Anyinasuso - Nyameadom 1	14.00	Completed
41	Ashanti	DFR	Upgrading/Surfacing	Asabi - Buobai	4.50	Completed
42	Ashanti	DFR	Upgrading/Surfacing	Asamang - Yonso	5.00	Completed
43	Ashanti	DFR	Upgrading/Surfacing	Asankare - Kwaabeng - Amoana Praso	17.65	Completed
44	Ashanti	DFR	Upgrading/Surfacing	Bekwai - Adankragya & others	11.33	Completed
45	Ashanti	DFR	Upgrading/Surfacing	Bepoase - Kokoteasua - Wiamoase	10.00	Completed
46	Ashanti	DFR	Upgrading/Surfacing	Bepoase - Tetrem	7.50	Completed
47	Ashanti	DFR	Upgrading/Surfacing	Bit Surf Of Pokukrom - Awherewam - Sabronum	15.20	Completed

#	REGION	AGENCY	ACTIVITY	PROJECT DESCRIPTION	LENGTH (KM)	STATUS
48	Ashanti	DFR	Upgrading/Surfacing	Boamang - Kyekyewere	20.00	Completed
49	Ashanti	DFR	Upgrading/Surfacing	Bosomkyekye - Bunuso	8.00	Completed
50	Ashanti	DFR	Upgrading/Surfacing	Dawusaso - Abouso	11.20	Completed
51	Ashanti	DFR	Upgrading/Surfacing	Fiankoma - Hia	14.52	Completed
52	Ashanti	DFR	Upgrading/Surfacing	Fomena - Kusa & Kusa - Dinkyie	6.50	Completed
53	Ashanti	DFR	Upgrading/Surfacing	Formanso Jn-Mamfe Ahyiresu Ph. li F/Rd	6.20	Completed
54	Ashanti	DFR	Upgrading/Surfacing	Jacobu - Fiankoma	6.20	Completed
55	Ashanti	DFR	Upgrading/Surfacing	Juansa Town Roads	4.65	Completed
56	Ashanti	DFR	Upgrading/Surfacing	Kokofu - Asaamang	10.00	Completed
57	Ashanti	DFR	Upgrading/Surfacing	Kokofu - Asamang - Esaase	10.00	Completed

#	REGION	AGENCY	ACTIVITY	PROJECT DESCRIPTION	LENGTH (KM)	STATUS
58	Ashanti	DFR	Upgrading/Surfacing	Kona Town Roads	2.00	Completed
59	Ashanti	DFR	Upgrading/Surfacing	Konongo - Dickson	11.65	Completed
60	Ashanti	DFR	Upgrading/Surfacing	Bepoase - Funifini	11.50	Completed
61	Ashanti	DFR	Upgrading/Surfacing	Bonkwaso Junction Junction - Bonkwaso	10.00	Completed
62	Ashanti	DFR	Upgrading/Surfacing	Manso Kensere - Watereso 2	10.00	Completed
63	Ashanti	DFR	Upgrading/Surfacing	Mpasatia Town Roads	4.00	Completed
64	Ashanti	DFR	Upgrading/Surfacing	Ntoraku jn - Ntoraku	4.90	Completed
65	Ashanti	DFR	Upgrading/Surfacing	Odaho - Nweneso	10.00	Completed
66	Ashanti	DFR	Upgrading/Surfacing	Ofinso - Nsutem& Bodomase - Boamang etc	30.50	Completed
67	Ashanti	DFR	Upgrading/Surfacing	Pemenase - Beposo & others	25.90	Completed

#	REGION	AGENCY	ACTIVITY	PROJECT DESCRIPTION	LENGTH (KM)	STATUS
68	Ashanti	DFR	Upgrading/Surfacing	Poano-Ntinanko-Adowa Ph. 2	6.00	Completed
69	Ashanti	DFR	Upgrading/Surfacing	Subriso jn Subriso	8.00	Completed
70	Ashanti	DFR	Upgrading/Surfacing	Swedru - Aboabogya	8.80	Completed
71	Ashanti	DUR	Upgrading/Surfacing	Upgrading Bekwai Town Roads	9.30	Completed
72	Ashanti	GHA	Upgrading/Surfacing	Upgrading of Mampong – Kofiase Road (km 0.0-14.0), Lot 2	14.00	Completed
73	Ashanti	DFR	Upgrading/Surfacing	Upgrading Of Selected Feeder Roads In Ashanti Region - Sinohydro Lot 8	56.00	Completed
74	Ashanti	DFR	Upgrading/Surfacing	Wiamoase - Tetrem	6.00	Completed
75	Ashanti	DFR	Upgrading/Surfacing	Yabi - Twedie	3.00	Completed
76	Ashanti	GHA	Upgrading/Surfacing	Upgrading of Asankare - Krofa - Juansa Road (28.5km) and Krofa - Brantuokrom - Magyeda Road (20.5km)	49.00	Completed
77	Ashanti	GHA	Rehabilitation	Upgrading of Amantena Junction - Wiawso - Senkye Road (40.3km)	40.30	Completed

#	REGION	AGENCY	ACTIVITY	PROJECT DESCRIPTION	LENGTH (KM)	STATUS
78	Ashanti	GHA	Rehabilitation	Obuasi Junction - Dunkwa	13.80	Completed
79	Ashanti	DUR	Bridge	Susanso - Anloga Over Susa		Substantially Completed
80	Ashanti	GHA	Upgrading/Surfacing	Ofoase - Kokoben Adjamasu	17.00	Completed
81	Ashanti	GHA	Upgrading/Surfacing	Atimatim - Aboabogya	9.00	Completed
	Ashanti Total				1877.03	

NO.	REGION	MUNICIPALITY	ROAD NAME	LENGTH (KM)
1	Ashanti	Manhyia - KMA	Antoa Road	2.70
2	Ashanti	Manhyia - KMA	Akwesi Agyemang Road	0.52
3	Ashanti	Manhyia - KMA	Ashanti New Road	2.50
4	Ashanti	Manhyia - KMA	Dichemso Road	1.90
5	Ashanti	Manhyia - KMA	Plaza Link	1.35
6	Ashanti	Manhyia - KMA	Boundary Road	0.25
7	Ashanti	Juaben Municipal Assembly	Juaben -Effiduase Road & Access	2.46
8	Ashanti	Juaben Municipal Assembly	Juaben Shs Road	1.13
9	Ashanti	Juaben Municipal Assembly	Juaben Palace Car Park	0.13
10	Ashanti	Juaben Municipal Assembly	Nana Akosua Akyemaa Station	0.11
11	Ashanti	Juaben Municipal Assembly	Place Front Road	0.13
12	Ashanti	Juaben Municipal Assembly	Palace Link Road	0.30
13	Ashanti	Juaben Municipal Assembly	Nana Adarkwa Yiadom Ave.	0.12
14	Ashanti	Juaben Municipal Assembly	Hospital Road	1.20
15	Ashanti	Juaben Municipal Assembly	Hospital Links	0.25

MINISTRY OF ROADS AND HIGHWAYS REGIONAL BREAKDOWN OF COMPLETED ASPHALTIC OVERLAYS (2017 -2022)

NO.	REGION	MUNICIPALITY	ROAD NAME	LENGTH (KM)
16	Ashanti	Nhyieso - KMA	Samuel Kofi Asiedu Road	0.99
17	Ashanti	Nhyieso - KMA	Osei Nkantabisa Avenue	0.32
18	Ashanti	Nhyieso - KMA	Ofori Kuragu Avenue	0.40
19	Ashanti	Nhyieso - KMA	Dcop Timbilla Road	0.60
20	Ashanti	Nhyieso - KMA	Arch Bishop Sarong Road	1.50
21	Ashanti	Nhyieso - KMA	Nana Adu Boahene li Road	1.25
22	Ashanti	Nhyieso - KMA	Sunset Road (Ohene Agyekum Drive)	0.72
23	Ashanti	Nhyieso - KMA	Osei Tuffuor Bypass (Southern Bypass)	0.46
24	Ashanti	Nhyieso - KMA	Prof. Owusu Addo Close	0.66
25	Ashanti	Nhyieso - KMA	S.K. Boafo Road	0.37
26	Ashanti	Nhyieso - KMA	Emmanuel Medical Drive	0.15
27	Ashanti	Nhyieso - KMA	Adiembra Access 1(Pentecost Road)	0.30
28	Ashanti	Nhyieso - KMA	Oduro Sarpong	0.12
29	Ashanti	Nhyieso - KMA	Adiembra Road	3.57
30	Ashanti	Manhyia - KMA	Mbrom Link	1.02

NO.	REGION	MUNICIPALITY	ROAD NAME	LENGTH (KM)
31	Ashanti	Manhyia - KMA	Osons Avenue	0.60
32	Ashanti	Manhyia - KMA	Mampong Road	0.97
33	Ashanti	Subin - KMA	Adonten-Alabar	0.62
34	Ashanti	Subin - KMA	Maxwell Road	1.42
35	Ashanti	Subin - KMA	Prempeh Assembly Hall Internal Roads	0.41
36	Ashanti	Subin - KMA	Prempeh S.H.S Internal Roads And Links	1.73
37	Ashanti	Subin - KMA	Kumasi Technical University Internal Road	1.60
38	Ashanti	Bantama - KMA	Islamic S.H.S Internal Roads	0.58
39	Ashanti	Bantama - KMA	Adoato-Adumanu-2Nd Brigade Road & Accesses	3.20
40	Ashanti	Bantama - KMA	Kumasi Girls Main Entrance Road	0.23
41	Ashanti	Bantama - KMA	Akoko Specs-Bremang Junction (Kovak Road)	2.42
42	Ashanti	Bantama - KMA	Abrepo-Barekese Road & Accesses	5.69
43	Ashanti	Bantama-KMA	Western By-Pass	1.84
44	Ashanti	Suame Municipal Assembly	Onyame Nkabi Link Road	0.88
45	Ashanti	Oforikrom Municipal Assembly	Tech. Junction-Anloga Junction	2.60

NO.	REGION	MUNICIPALITY	ROAD NAME	LENGTH (KM)
46	Ashanti	Asokore- Mampong Municipal Assembly	Anloga Junction - Airport Roundabout	1.10
47	Ashanti	Ejisu Municipal Assembly	Ejisu - Apromase	9.60
48	Ashanti	Ejisu Municipal Assembly	Apromase- Oduom	6.96
49	Ashanti	Ejisu Municipal Assembly	Ejisu - Ampabame Onwe Road	6.10
50	Ashanti	Tafo Municipal Assembly	Bremang Ugcc Road And Access	5.50
51	Ashanti	Juaben Municipal Assembly	Nana Otuo Siriboe li Avenue Links	2.10
52	Ashanti	Juaben Municipal Assembly	Nana Akyamaa I Street	0.73
53	Ashanti	TAFO	Methodist JuncAbaawa Ruth	1.16
54	Ashanti	TAFO	Assemblies Of God - Tafo Market Road	0.83
55	Ashanti	TAFO	Okess Jn-Pankrono Est. Junc.	0.75
56	Ashanti	TAFO	Kodua JuncBuokrom Est. F-Line	1.91
57	Ashanti	TAFO	Buokrom Est. A-Line Jn - Abease Jn	0.99
58	Ashanti	TAFO	Abease Jn F-Line	1.18
59	Ashanti	TAFO	Moro Market Rd	0.75
60	Ashanti	TAFO	Abawa Ruth Road	1.70

NO.	REGION	MUNICIPALITY	ROAD NAME	LENGTH (KM)
61	Ashanti	TAFO	Tafo Hospital Rd	0.59
62	Ashanti	TAFO	Moshie Zongo-Premier Nursing Junc.	0.48
63	Ashanti	TAFO	Premier Nursing Junc Noble Prince	0.54
64	Ashanti	TAFO	Noble Prince - Kodua Junction	1.70
65	Ashanti	TAFO	Sepe Buokrom -Cita Print Press	0.63
66	Ashanti	TAFO	Cita Printing Press- Moshie Zongo	0.23
67	Ashanti	TAFO	Magazine New Road	1.98
68	Ashanti	TAFO	Nana Agonahene Street	0.42
69	Ashanti	TAFO	Abusau Panin Kwabena Anim Rd	1.46
70	Ashanti	TAFO	Plaza JuncNyenyawso Rd	0.28
71	Ashanti	TAFO	Nyenyawso Presby Rd Link 1	0.34
72	Ashanti	TAFO	Nyenyawso-Moshie Zongo Rd	1.65
73	Ashanti	KMA/SUAME	Krofrom Traffic Light Washing Bay Rd.	0.64
74	Ashanti	KMA	Serwaa Nyarko Rd	0.89
75	Ashanti	KMA	Serwaa Nyarko Rd Link 1	0.09

NO.	REGION	MUNICIPALITY	ROAD NAME	LENGTH (KM)
76	Ashanti	TAFO	Nana Agonahene Street	0.42
77	Ashanti	TAFO	Abusau Panin Kwabena Anim Rd	1.46
78	Ashanti	TAFO	Plaza JuncNyenyawso Rd	0.28
79	Ashanti	TAFO	Nyenyawso Presby Rd Link 1	0.34
80	Ashanti	TAFO	Nyenyawso-Moshie Zongo Rd	1.65
81	Ashanti	EJISU	Jachie JuncAkwaduo Rd	0.84
82	Ashanti	EJISU	Jachie Anglican Clinic - Min. Residence Rd	0.50
83	Ashanti	EJISU	Jachie Palace Rd	0.56
84	Ashanti	OFORIKROM/ASOKORE MAMPONG	Anloga Junction To Airport R/A	5.00
85	Ashanti	EJISU	Fumesua Township Road A	0.16
86	Ashanti	EJISU	Fumesua Township Road B	0.17
87	Ashanti	EJISU	Fumesua Township Road C	0.41
88	Ashanti	EJISU	Fumesua Township Road D	0.17
89	Ashanti	EJISU	Fumesua Township Road E	0.10
90	Ashanti	EJISU	Fumesua Township Road F	0.09

NO.	REGION	MUNICIPALITY	ROAD NAME	LENGTH (KM)
91	Ashanti	EJISU	Fumesua Industrial Area (Noda Hotel) Road A	0.06
92	Ashanti	EJISU	Fumesua Industrial Area (Pokupharma) Rd B	0.61
93	Ashanti	EJISU	Fumesua Industrial Area Road C	0.12
94	Ashanti	EJISU	Fumesua Industrial Area Road D	0.27
95	Ashanti	EJISU	Fumesua Industrial Area Road E (Efpac Rd)	0.33
96	Ashanti	KMA	Airport R/A -Suame R/A	1.64
97	Ashanti	KMA	Samuel Kofi Asiedu Road	0.99
98	Ashanti	KMA	Osei Nkantabisa Avenue	0.32
99	Ashanti	KMA	Ofori Kuragu Avenue	0.40
100	Ashanti	KMA	Dcop Timbilla Road	0.60
101	Ashanti	KMA	Arch Bishop Sarong Road	1.50
102	Ashanti	KMA	Nana Adu Boahene li Road	1.25
103	Ashanti	KMA	Sunset Road (Ohene Agyekum Drive)	0.72
104	Ashanti	KMA	Osei Tuffuor Bypass (Southern Bypass)	0.46
105	Ashanti	KMA	Prof. Owusu Addo Close	0.66

NO.	REGION	MUNICIPALITY	ROAD NAME	LENGTH (KM)
106	Ashanti	KMA	S.K. Boafo Road	0.37
107	Ashanti	KMA	Emmanuel Medical Drive	0.15
108	Ashanti	KMA	Adiembra Access 1(Pentecost Road)	0.30
109	Ashanti	KMA	Oduro Sarpong	0.12
110	Ashanti	KMA	Adiembra Road	3.57
111	Ashanti	KMA	Osons Avenue	0.60
112	Ashanti	KMA	Mampong Road	0.97
113	Ashanti	KMA	Adonten-Alabar	0.62
114	Ashanti	KMA	Maxwell Road	1.42
115	Ashanti	OFORIKROM	Tech Junction-Anloga Junction	2.60
116	Ashanti	JUABEN	Juaben Methodist Rd	0.36
117	Ashanti	JUABEN	Methodist Rd Link 1	0.17
118	Ashanti	JUABEN	Juaben Queen Mother Rd	0.10
119	Ashanti	JUABEN	Nana Akuamuah Boateng Ave	0.15
120	Ashanti	JUABEN	Palace Dual Rd	0.19

NO.	REGION	MUNICIPALITY	ROAD NAME	LENGTH (KM)
121	Ashanti	JUABEN	Apemso Rd	1.27
122	Ashanti	JUABEN	Juaben Hospital Rd	0.11
123	Ashanti	JUABEN	Ware House Rd 1	0.03
124	Ashanti	JUABEN	Ware House Rd 2	0.02
125	Ashanti	JUABEN	Ware House Rd 3	0.01
126	Ashanti	JUABEN	Juaben -Effiduase Road & Access	2.46
127	Ashanti	JUABEN	Juaben Shs Road	0.13
128	Ashanti	JUABEN	Juaben Palace Car Park	0.13
129	Ashanti	JUABEN	Nana Akosua Akyemaa Station	0.11
130	Ashanti	JUABEN	Place Front Road	0.13
131	Ashanti	JUABEN	Palace Link Road	0.30
132	Ashanti	JUABEN	Nana Adarkwa Yiadom Ave.	0.12
133	Ashanti	JUABEN	Hospital Road	1.20
134	Ashanti	JUABEN	Hospital Links	0.25
135	Ashanti	JUABEN	Nana Otuo Siriboe li Avenue	0.74

NO.	REGION	MUNICIPALITY	ROAD NAME	LENGTH (KM)
136	Ashanti	JUABEN	Nana Otuo Siriboe li Avenue Links	0.15
137	Ashanti	JUABEN	Nana Akyamaa I Street	0.09
138	Ashanti	OFORIKROM	Oforikrom Main Road	1.24
139	Ashanti	OFORIKROM	Anloga/Onion Market Road	0.33
140	Ashanti	OFORIKROM	Anloga Market Road 2	0.25
141	Ashanti	OFORIKROM	Link Roads	1.60
142	Ashanti	OFORIKROM	Gariba Street	0.01
143	Ashanti	OFORIKROM	Station Road	0.03
144	Ashanti	KMA / SUBIN	Unity Oil JuncT.I. Amass Sch Junc. Rd	0.31
145	Ashanti	KMA / SUBIN	Utrak Rd	0.26
146	Ashanti	KMA / SUBIN	S.E Amankwah Rd	0.82
147	Ashanti	KMA / SUBIN	W.E K Ennin Rd	0.69
148	Ashanti	KMA / SUBIN	Latter Day Saints Church Rd.	0.31
149	Ashanti	KMA / SUBIN	Mckeon Rd	2.67
150	Ashanti	KMA / SUBIN	Plus 2	0.38

NO.	REGION	MUNICIPALITY	ROAD NAME	LENGTH (KM)
151	Ashanti	KMA / SUBIN	Cedar Crescent Rd	0.18
152	Ashanti	KMA / SUBIN	Kofi Adomako Rd	0.33
153	Ashanti	KMA / SUBIN	F.E Boamah Street	0.63
154	Ashanti	BANTAMA	Kath Mri Centre Road	0.70
155	Ashanti	BANTAMA	Accident And Emergency Care Unit Road (Car Park)	0.39
156	Ashanti	BANTAMA	Nursing And Midwifery Training School	0.86
157	Ashanti	KWADASO	Kwadaso - Denkyemmuoso	0.73
158	Ashanti	KWADASO	Ipt-Nyankyerase Rd	2.50
159	Ashanti	KWADASO	Nyankyerase-Apatrapa Rd	2.45
160	Ashanti	KWADASO	Access Roads Nyankyerase-Apatrapa	0.27
161	Ashanti	KWADASO	Access Roads Ipt-Nyankyerase	0.34
162	Ashanti	KWADASO	Kwadaso Main Road	1.41
163	Ashanti	KWADASO	Edwenase Road	0.51
164	Ashanti	KWADASO	Patasi Estate Road	0.92
165	Ashanti	KWADASO	Akosua Dwamina Street	0.10

NO.	REGION	MUNICIPALITY	ROAD NAME	LENGTH (KM)
166	Ashanti	KWADASO	Wiafe Akenten Street	0.10
167	Ashanti	KWADASO	Mt Olive Presby Street	0.10
168	Ashanti	KWADASO	Amma Agyeman Street	0.10
169	Ashanti	KWADASO	Samuel K Ansong Street	0.03
170	Ashanti	KWADASO	Cecilia Akoto Road	0.05
171	Ashanti	NHYIAESO	Champion Road	0.23
172	Ashanti	NHYIAESO	Champion Road Link	0.10
173	Ashanti	NHYIAESO	Royal Palm Road	0.38
174	Ashanti	NHYIAESO	Kwame Ampofo Road	0.34
175	Ashanti	NHYIAESO	Kwame Ampofo Road Link	0.09
176	Ashanti	NHYIAESO	Gra Guest House Road	0.45
177	Ashanti	NHYIAESO	Lawyer Boakye Street	0.70
178	Ashanti	NHYIAESO	Neem Street	0.90
179	Ashanti	NHYIAESO	National Security Service Road	0.45
180	Ashanti	NHYIAESO	Osei Nkwantabisa Ave	0.70

NO.	REGION	MUNICIPALITY	ROAD NAME	LENGTH (KM)
181	Ashanti	NHYIAESO	Lady Julia Road	0.24
182	Ashanti	NHYIAESO	Kuffour I Street	0.30
183	Ashanti	NHYIAESO	Lawyer S. K Somotey Road	0.37
184	Ashanti	ASOKWA	Lawyer Totoe Crescent	0.47
185	Ashanti	ASOKWA	Dr. Amoako Tuffuor Street	0.63
186	Ashanti	ASOKWA	Dr. Amoako Tuffuor Street Link	0.04
187	Ashanti	ASOKWA	Black Panther Street	0.21
188	Ashanti	ASOKWA	Lawyer Prempeh Stret	0.09
189	Ashanti	ASOKWA	Bawah Timbers Avenue	0.26
190	Ashanti	ASOKWA	Sk Bour Link	0.11
191	Ashanti	ASOKWA	Airtel/Tigo Office Road	0.12
192	Ashanti	ASOKWA	Amango Ase Street	0.26
193	Ashanti	ASOKWA	St Paul Jhs Road	0.40
194	Ashanti	ASOKWA	Kwabena Nkrumah Street	0.44
195	Ashanti	ASOKWA	Abena Achiaa Street 1	0.15

NO.	REGION	MUNICIPALITY	ROAD NAME	LENGTH (KM)
196	Ashanti	ASOKWA	Abena Achiaa Street 2	0.07
197	Ashanti	ASOKWA	Kwaku Atta Lane	0.22
198	Ashanti	ASOKWA	Mensah Yiadom Avenue	0.45
199	Ashanti	ASOKWA	Konadu-Bronya Avenue	0.66
200	Ashanti	ASOKWA	Kwaku Okyere Road	0.19
201	Ashanti	KWADASO	Sofoline To Santasi	2.30
202	Ashanti	KWADASO	Dr. Kwakye Maafo	1.10
203	Ashanti	KWADASO	Kwadaso To Agric Nzema	0.68
204	Ashanti	KWADASO	Baptist Street	1.09
205	Ashanti	KWADASO	Akosua Dwamina Link 1	0.10
206	Ashanti	KWADASO	Dr. Anane Street	0.16
207	Ashanti	KWADASO	Opoku Ware School	0.09
208	Ashanti	KWADASO	Administration Acess Rhs	0.13
209	Ashanti	KWADASO	Martyrs Of Uganda Road	0.27
210	Ashanti	KWADASO	Headmaster'S Short Access	0.03

NO.	REGION	MUNICIPALITY	ROAD NAME	LENGTH (KM)
211	Ashanti	KWADASO	Car Park Acess Road (D Hall)	0.13
212	Ashanti	KWADASO	Administration Access Lhs	0.24
213	Ashanti	KWADASO	Hopexchange Medical Centre Road	0.95
214	Ashanti	KWADASO	Owass Stadium	0.21
215	Ashanti	KWADASO	Owass Stadium Acess	0.18
216	Ashanti	TAFO	Airport R/A - Buokrom Estate Juction Road	2.00
217	Ashanti	MANHYIA	Manhyia Palace Road	0.20
218	Ashanti	MANHYIA	Antoa Rd	2.93
219	Ashanti	MANHYIA	Kotoko Road	1.11
220	Ashanti	MANHYIA	Ashante New Rod	1.55
221	Ashanti	MANHYIA	Dechemso Road	1.78
222	Ashanti	MANHYIA	Akwesi Agyemang Road	0.50
223	Ashanti	BANTAMA	Abrepo Road	5.48
224	Ashanti	BANTAMA	Abrepo Access Roads	0.60
225	Ashanti	BANTAMA	Western Bypass Dual Carriage Road	2.59

MINISTRY OF ROADS AND HIGHWAYS
REGIONAL BREAKDOWN OF COMPLETED ASPHALTIC OVERLAYS (2017 -2022)

NO.	REGION	MUNICIPALITY	ROAD NAME	LENGTH (KM)
226	Ashanti	BANTAMA	Bantama High Street~Unity Road	0.49
227	Ashanti	MANHYIA	Plaza Link	0.30
228	Ashanti	BANTAMA	Kumasi Girls High School Internal Roads	0.23
229	Ashanti	BANTAMA	Prempeh Shs And Accesses Internal Roads	1.74
230	Ashanti	BANTAMA	Nurses Quarters	0.34
231	Ashanti	BANTAMA	Kwabena Appiah	3.32
232	Ashanti	BANTAMA	Islamic Shs Internal Roads	0.58
233	Ashanti	EJISU	Apromase~Odum Road	6.21
234	Ashanti	EJISU	Apromase Access Road	0.55
235	Ashanti	EJISU	Ejisu~Apromse Road	8.02
236	Ashanti	EJISU	Ejisu~Ampabame Road	5.24
237	Ashanti	EJISU	Ejisu~Ampabame Accesses	0.26
238	Ashanti	EJISU	Ejisu Onwe & Zongo Road	0.20
239	Ashanti	SUAME	Kyei Mensah Bonsu Road(Ugc Road)	3.37
240	Ashanti	SUAME	Kovork Road	2.33

NO.	REGION	MUNICIPALITY	ROAD NAME	LENGTH (KM)
241	Ashanti	SUAME	Onyame Nkaabi Road	0.81
242	Ashanti	SUAME	Kantinka Donkor Fordjour Road	1.60
243	Ashanti	SUAME	Suame Roadabout	0.30
244	Ashanti	SUAME	Ash Town Leg Dual Carriage Road	0.20
245	Ashanti	SUAME	Tafo Pankrono Leg Dual Carriage Rd	0.35
246	Ashanti	SUAME	Suame Magazine Leg Dual Carriage	0.29
247	Ashanti	SUAME	Krofrom Leg Dual Carriage	0.14
248	Ashanti	SUBIN	Kumasi Technical University Internal Roads	0.44
249	Ashanti	SUBIN-ASAFO	Prempeh Assembly Hall Internal Roads	0.42
250	Ashanti	TAFO	Okess Shs Internal Roads	0.15
251	Ashanti	ASANTE MAMPONG	Selected Roads In Mampong	10.00
252	Ashanti	OBUASI	Selected Roads In Obuasi	10.00
253	Ashanti	Bekwai	Bekwai Town Roads	5.00
254	Ashanti	Juaben	Nana Yaw Sarpong Avenue, Juaben	1.28
255	Ashanti	Juaben	7Th Lane, Juaben	0.18

NO.	REGION	MUNICIPALITY	ROAD NAME	LENGTH (KM)
256	Ashanti	Juaben	7Th Lane Link, Juaben	0.03
257	Ashanti	Juaben	Nana Akuamoah Boateng Avenue, Juaben	0.36
258	Ashanti	Juaben	Nana Osei Mensah Street,Juaben	0.28
259	Ashanti	Juaben	Juaben L/A School Road	0.97
260	Ashanti	Suame	Kofi Genfi li Road, Suame	1.40
261	Ashanti	Suame	Suame Kotoko Road	0.90
262	Ashanti	Suame	Islamic School Road, Suame	0.63
263	Ashanti	Suame	Kofi Senya/Municipal Drive, Suame	0.97
264	Ashanti	Suame	Chief Imam/Market Road, Suame	0.35
265	Ashanti	Nkawie/Atwima Nwabiagya	Toase Shs Loop	0.90
266	Ashanti	Nkawie/Atwima Nwabiagya	Toase Shs Link	0.12
267	Ashanti	Nkawie/Atwima Nwabiagya	Toase Chief Palace-Sda	0.95
268	Ashanti	Nkawie/Atwima Nwabiagya	21St February Road, Toase	0.25
269	Ashanti	Nkawie/Atwima Nwabiagya	Cemetary Road, Toase	1.05
270	Ashanti	Nkawie/Atwima Nwabiagya	Toase -Gyankobaah	1.20

NO.	REGION	MUNICIPALITY	ROAD NAME	LENGTH (KM)
271	Ashanti	Suame	Suame Suame Main Road (Suame Magazine)	
272	Ashanti	Various	Various	58.36
	Ashanti Total			343.91

BONO REGION



ASPHALTIC OVERLAY ON DORMAA AHENKRO TOWN ROADS – BR





MINISTRY OF ROADS & HIGHWAYS

REGION/ACTIVITY	LENGTH (KM)
Bono	447.63
Asphalt Overlay	25.13
Construction	19.70
Gravelling/Regravelling	319.50
Rehabilitation	6.00
Upgrading/Surfacing	77.30

DETAILS OF COMPLETED PROJECTS BY REGIONS (JANUARY 2017 - DECEMBER 2022)

#	REGION	AGENCY	ACTIVITY	PROJECT DESCRIPTION	LENGTH (KM)	STATUS
82	Bono	DUR	Asphalt Overlay	Asphaltic Overlay of Selected Roads In the Bono Region	25.13	Completed
83	Bono	DUR	Construction	Construction Of Nkrankrom, Wawasua Estate and Penkwase Roads	19.70	Completed
84	Bono	Various	Gravelling/Regravelling	Various	298.00	Completed
85	Bono	DUR	Gravelling/Regravelling	Wamfie - Akwamu Road And Wamfie Town Roads (21.50Km)	21.50	Completed
86	Bono	DUR	Rehabilitation	Ermegency Rehabilitation Of Selected Roads In Berekum Municipality (3.00Km) - Lot 1	3.00	Completed
87	Bono	GHA	Rehabilitation	Rehabilitation Of Nkrankwanta Town Roads	3.00	Completed
88	Bono	DFR	Upgrading/Surfacing	Asutiano -Dormaa Akwamu -Akontanim - Ph2	10.70	Completed
89	Bono	DFR	Upgrading/Surfacing	Berekum - Koraso Ph 2	6.50	Completed
90	Bono	DFR	Upgrading/Surfacing	Botokrom -Nkyenkyemem - Abrikasu - Ph 2	11.35	Completed
91	Bono	DFR	Upgrading/Surfacing	Dormaa Ahenkro -Baabianiha	11.30	Completed

#	REGION	AGENCY	ACTIVITY	PROJECT DESCRIPTION	LENGTH (KM)	STATUS
92	Bono	DFR	Upgrading/Surfacing	Kofibadukrom Jn -Duasidan	5.50	Completed
93	Bono	GHA	Upgrading/Surfacing	Upgrading Of Kofibadukrom Jn Kofbadukrom Road (Km 0+000 - 5+000)	5.00	Completed
94	Bono	DUR	Upgrading/Surfacing	Upgrading Of Wenchi Shs,Akontaitum,Kaamu And Viglosam Roads In Wenchi (4.95Km)	4.95	Completed
95	Bono	DUR	Upgrading/Surfacing	Sunyani & Berekum Inner City Roads	22.00	Completed
	Bono Total				447.63	

MINISTRY OF ROADS AND HIGHWAYS
REGIONAL BREAKDOWN OF COMPLETED ASPHALTIC OVERLAYS (2017 - 2022)

NO.	REGION	MUNICIPALITY	ROAD NAME	LENGTH (KM)
273	Bono	Dormaa Municipal Assembly	Berekum - Gonokrom (Left)	0.30
274	Bono	Dormaa Municipal Assembly	Berekum - Gonokrom (Right)	2.30
275	Bono	Dormaa Municipal Assembly	Presby Hospital - Baccsdd Rabrit	2.30
276	Bono	Dormaa Municipal Assembly	Big Base - O.A	0.20
277	Bono	Dormaa Municipal Assembly	Flavour - Kaseman	0.20
278	Bono	Dormaa Municipal Assembly	Shell - Chief Palace	0.80
279	Bono	Dormaa Municipal Assembly	Palace Roads	0.20
280	Bono	Dormaa Municipal Assembly	Palace -Hon. Agyemanu	0.40
281	Bono	Dormaa Municipal Assembly	Police Hq - Stadium	1.00
282	Bono	Sunyani	Penkoase Road	2.23
283	Bono	Sunyani	Main Road (N6)	5.90
284	Bono	Brekum	Scotch Road	1.50
285	Bono	Brekum	Kato Road	0.30
286	Bono	Brekum	Palace Link	0.30
287	Bono	Brekum	Mpatapo	3.50

NO.	REGION	MUNICIPALITY	ROAD NAME	LENGTH (KM)
288	Bono	Brekum	Apraku Road	2.00
289	Bono	Brekum	Zongo Roads	0.60
290	Bono	Brekum	Biadan Road	1.10
	Bono Total			25.13

BONG FAST REGION



UPGRADING OF PITOJN – WORASO (BER)





Page 59 of 231

MINISTRY OF ROADS & HIGHWAYS

DETAILS OF COMPLETED PROJECTS BY REGIONS (JANUARY 2017 - DECEMBER 2022)

REGION/ACTIVITY	LENGTH (KM)		
Bono East	545.8		
Gravelling/Regravelling	396.00		
Rehabilitation	88.00		
Upgrading/Surfacing	61.80		

#	REGION	AGENCY	ACTIVITY	PROJECT DESCRIPTION	LENGTH (KM)	STATUS
96	Bono East	DFR	Rehabilitation	Rehabilitation of Atebubu Amanten	66.00	Completed
97	Bono East	Various	Gravelling/Regravelling	Various	396.00	Completed
98	Bono East	GHA	Upgrading/Surfacing	Upgrading Of Nkoranza - Jema Road (Km 0.0-15.0).	15.00	Completed
99	Bono East	DFR	Upgrading/Surfacing	Upgrading Of Pitojn-Woraso	8.70	Completed
100	Bono East	DFR	Rehabilitation	Komfokrom - Dogo Akura - Tafain	22.00	Completed
101	Bono East	DUR	Upgrading/Surfacing	Atebubu Town Roads	4.00	Completed
102	Bono East	DFR	Upgrading/Surfacing	Upgrading Of Abease - Cheremo - Zabramma (Km12.0 - 23.0Km) Ph.2	11.00	Substantially Completed
103	Bono East	DFR	Upgrading/Surfacing	Upgrading Of Abease - Cheremo - Zabramma (Km0.0 - 12.0Km) Ph.1	12.00	Substantially Completed
104	Bono East	DFR	Upgrading/Surfacing	Upgrading Of Abease - Cheremo - Zabramma (Km23.0 - 34.1Km) Ph.3	11.10	Substantially Completed
	Bono East Total				545.80	

CENTRAL REGION



RECONSTRUCTION OF BAWJIASE – ADEISO





MINISTRY OF ROADS & HIGHWAYS

REGION/ACTIVITY	LENGTH (KM)
Central	837.64
Asphalt Overlay	52.08
Bridge	11No.
Construction	22.00
Gravelling/Regravelling	454.32
Partial Reconstruction	70.20
Rehabilitation	58.84
Resealing	6.00
Upgrading/Surfacing	169.20

DETAILS OF COMPLETED PROJECTS BY REGIONS (JANUARY 2017 - DECEMBER 2022)

#	REGION	AGENCY	ACTIVITY	PROJECT DESCRIPTION	LENGTH (KM)	STATUS
105	Central	DUR	Asphalt Overlay	Asphaltic Overlay of Selected Roads In the Central Region	52.08	Completed
106	Central	GHA	Rehabilitation	Assin Foso - Twifo Praso	19.70	Completed
107	Central	DFR	Upgrading/Surfacing	Bitumen Surfaing Of Brofoyedur - Odoo - Powuakwa (Km 3.00 - 8.30)	5.30	Completed
108	Central	GHA	Bridge	Breman Asikuma – Amanfopong (20m)		Substantially Completed
109	Central	GHA	Bridge	Breman Asikuma – Amanfopong (35m)		Substantially Completed
110	Central	DFR	Bridge	Bridge Construction of 25M, 20M & 40M SPAN BRIDGES NOS CR/S/05, CR/S/07 & CR/S/08 over rivers Akora, Osene and Okyi		Completed
111	Central	DUR	Bridge	Bridge over Okurudu stream –		Substantially Completed
112	Central	DUR	Construction	Cape Coast Inner City Roads	22.00	Completed
113	Central	DFR	Bridge	Construction Of 105M Span Steel Bridge No. Cr/B/01/ On Suprudo - Ammissano - Mankesim Feeder Road	105m	Completed
114	Central	DFR	Bridge	Construction Of 70M Span Steel Bridge No. Cr/B/02/ On Hwidiem - Kushea Feeder Road	70m	Completed

#	REGION	AGENCY	ACTIVITY	PROJECT DESCRIPTION	LENGTH (KM)	STATUS
115	Central	DFR	Upgrading/Surfacing	Ekwamkrom - Manso	11.88	Completed
116	Central	DFR	Upgrading/Surfacing	Kushea-Abotareye-Akwawusu- Atweneboana Jn. Ph 2	16.50	Completed
117	Central	GHA	Rehabilitation	Mankessim - Ayeldu	20.00	Completed
118	Central	DFR	Upgrading/Surfacing	Nkwantanum - Asaman Ph 2	5.00	Completed
119	Central	GHA	Partial Reconstruction	Partial Reconstruction Of Agona Swedru - Bawjiase Road (25.2Km)	25.20	Completed
120	Central	GHA	Partial Reconstruction	Partial Reconstruction Of Bawjiase - Adeiso (15Km)	15.00	Completed
121	Central	GHA	Partial Reconstruction	Partial Reconstruction Of Cape Coast - Twifo Praso Road (5.4 - 35.0) And Access Road To Kakum National Park (0.44Km)	30.00	Completed
122	Central	DUR	Rehabilitation	Rehabilitation Of Bobikuma Road	0.96	Completed
123	Central	DUR	Rehabilitation	Rehabilitation Of Dunkwa Government Hospital Area Roads (5.00Km)	5.00	Completed
124	Central	DUR	Rehabilitation	Rehabilitation Of Kwaprow Road	1.10	Completed

#	REGION	AGENCY	ACTIVITY	PROJECT DESCRIPTION	LENGTH (KM)	STATUS
125	Central	DUR	Rehabilitation	Rehabilitation Of Nkum Road	0.75	Completed
126	Central	DUR	Rehabilitation	Rehabilitation Of Selected Roads In Cape Coast Metropolitan Area, South Cape Coast	4.54	Completed
127	Central	GHA	Resealing	Resealing Of Cape Coast - Twifo Praso Road (Km 35 - 41)Lot 1	6.00	Completed
128	Central	DUR	Rehabilitation	Surfacing of Akwelley Road, Kasoa	1.95	Completed
129	Central	DUR	Rehabilitation	Surfacing of Kaemebre Road, Kasoa	2.22	Completed
130	Central	DUR	Rehabilitation	Surfacing of Kurankyekrom Road	1.12	Completed
131	Central	DUR	Rehabilitation	Surfacing of Obom Amanfrom Road, Kasoa	1.50	Completed
132	Central	DUR	Upgrading/Surfacing	Surfacing Of Selected Roads In Elmina Zongo Ph. 1 & 2	1.54	Completed
133	Central	Various	Gravelling/Regravelling	Various	454.32	Completed
134	Central	DFR	Bridge	Adugya Jnc (Nyinase) - Adugya - Kotokrom- Construction of Steel Bridge over Aklakpa		Completed

	ED PROJECTS - ALL REGION					
#	REGION	AGENCY	ACTIVITY	PROJECT DESCRIPTION	LENGTH (KM)	STATUS
135	Central	DFR	Upgrading/Surfacing	Assin Andoe - Homaho - Assin Adubiase Feeder Road PH I (km 0.00-7.00)	7.00	Substantially Completed
136	Central	DFR	Upgrading/Surfacing	Bitumen Surfacing of Bisease - Anyinasu PH. I (km 0.00-6.00)	6.00	Completed
137	Central	DFR	Upgrading/Surfacing	Bitumen Surfacing of Brofuyedur - Odoo (3.00km)	3.00	Completed
138	Central	DFR	Upgrading/Surfacing	Bitumen Surfacing of Abowin - Nkodwo - Asempanaye PH. II (8.50km)	8.50	Completed
139	Central	DFR	Upgrading/Surfacing	Bitumen Surfacing of Brofoyedur - Odoo - Powuakwa (km 3.00 - 8.30)	8.30	Completed
140	Central	DFR	Upgrading/Surfacing	Bitumen Surfacing of Camp - Adjoum (3.80km)	3.80	Completed
141	Central	DFR	Upgrading/Surfacing	Bitumen Surfacing of Ekwamkrom - Manso F/R(3.88) and Nyarkrom Town Roads & Others (8.0)	11.88	Completed
142	Central	DFR	Upgrading/Surfacing	Bitumen Surfacing of Jamra - Adandan (10.0km)	10.00	Completed
143	Central	DFR	Upgrading/Surfacing	Bitumen Surfacing of Kushea-Abotareye- Akwawusu-Atweneboana Jn. (16.50km)	16.50	Completed
144	Central	DFR	Bridge	Bitumen Surfacing of Nkwantanum - Asaman (5.00km) and construction of 20m Steel Bridge	5.00	Completed

#	REGION	AGENCY	ACTIVITY	PROJECT DESCRIPTION	LENGTH (KM)	STATUS
145	Central	DFR	Upgrading/Surfacing	Bitumen Surfacing of Nyakrom-Nsabaa (6.40km)	6.40	Completed
146	Central	DFR	Upgrading/Surfacing	Bitumen Surfacing of Nyarkrom - Bobikuma (12.50km)	12.50	Completed
147	Central	DFR	Upgrading/Surfacing	Bitumen Surfacing of Winneba - Sankor - Ojobi - Akoti (22.10km)	22.10	Completed
148	Central	DFR	Upgrading/Surfacing	Breman Asikuma - Asebem - Anyinabrim F/R PH II (km 9.00 - 14.80)	5.80	Substantially Completed
149	Central	DFR	Upgrading/Surfacing	Breman Asikuma - Asebem - Anyinabrim F/R PH III (km 14.80 - 22.00)	7.20	Substantially Completed
150	Central	DFR	Bridge	Construction of 25m Span Composite Bridge on Awotwe Jn Awotwe Feeder Road		Completed
	Central Total				837.64	

NO.	REGION	MUNICIPALITY	ROAD NAME	LENGTH (KM)
291	Central	Cape Coast	Pedu Adaaso Road	0.27
292	Central	Cape Coast	Cape Coast Regional Hospital Road	1.26
293	Central	Cape Coast	University Of Cape Coast Road	0.20
294	Central	Mfantseman	Wed Acquah Street, Anomabo	0.40
295	Central	Mfantseman	Supi Kb Annan Street, Anomabo	0.31
296	Central	Mfantseman	Kt Dadzie Street. Anomabo	0.35
297	Central	Mfantseman	Hon K Abaka-Quansah Street, Anomabo	0.49
298	Central	Mfantseman	Ja Annobil Street, Anomabo	1.13
299	Central	Cape Coast	Mfantsipim Blighter'S Road	0.67
300	Central	Cape Coast	Mfantsipim Bangalow Road	0.21
301	Central	Cape Coast	Mfantsipim Roundabout Road	0.13
302	Central	Cape Coast	Mfantsipim Balmer Acquah Road	0.48
303	Central	Cape Coast	Mfantsipim Assembly Loop	0.10
304	Central	Cape Coast	Mfantsipim Classroom Block Road	0.04
305	Central	Cape Coast	Mfantsipim Administration Road	0.03

NO.	REGION	MUNICIPALITY	ROAD NAME	LENGTH (KM)
306	Central	Cape Coast	Mfantsipim Master'S Drive	0.60
307	Central	Swedru	Market Road	0.63
308	Central	Swedru	Tufuhene Road	0.43
309	Central	Swedru	Ahmadiya Road	0.30
310	Central	Swedru	Major Sam By-Pass	0.11
311	Central	Swedru	Swedru Bawjiase Road	3.13
312	Central	Swedru	Swedru Senior High School	0.75
313	Central	Swedru	Superitendant Wy Eduful	0.42
314	Central	Swedru	Ekwamkrom Section Of Swedru-Winneba Road	0.40
315	Central	Swedru	Swedru Winneba Road	4.36
316	Central	Cape Coast	Ashanti Road	0.92
317	Central	Cape Coast	Sabbah Road	0.62
318	Central	Cape Coast	De-Graft Johnson	1.90
319	Central	Cape Coast	Cardinal Appiah Turkson Section	0.73
320	Central	Cape Coast	Aggrey Road	1.03

NO.	REGION	MUNICIPALITY	ROAD NAME	LENGTH (KM)
321	Central	Cape Coast	Sam Road	0.34
322	Central	Cape Coast	Attebury Link 1	0.46
323	Central	Cape Coast	Attebury Link 2	0.37
324	Central	Cape Coast	Attebury Road	0.66
325	Central	Cape Coast	Rcc Road	1.64
326	Central	Cape Coast	Nkanfoa Town Road	1.00
327	Central	Cape Coast	Nkanfoa Road	0.50
328	Central	Winneba	Windy Bay Road	0.60
329	Central	CapeCoast	Nkanfoa Rd	0.42
330	Central	CapeCoast	Adisadel School Rd	2.14
331	Central	CapeCoast	Meet Me There Rd	0.15
332	Central	CapeCoast	Degraft Johnson Rd	0.54
333	Central	Kasoa	Kasoa - Bawjiase Road	4.74
334	Central	Swedru	Winneba Oda Road	0.55
335	Central	Swedru	Residency Rd	0.33

NO.	REGION	MUNICIPALITY	ROAD NAME	LENGTH (KM)
336	Central	Swedru	Aquaye Street	0.10
337	Central	Swedru	Pipe Tank Rd	0.94
338	Central	Swedru	Gcb Market Rd	0.08
339	Central	Swedru	Nibmarket Rd	0.12
340	Central	Swedru	Ahamadiya Rd	0.75
341	Central	Swedru	Dweneho Rd	0.43
342	Central	Swedru	Zongo Rd	0.11
343	Central	Swedru	Daavi Street	0.19
344	Central	Swedru	Bebieniha Rd	0.22
345	Central	Swedru	New Era Rd	0.27
346	Central	Winneba	Coppa Junction - Prisons	0.41
347	Central	Winneba	Winneba Prisons	0.06
348	Central	Winneba	King Ghartey Street	0.19
349	Central	Winneba	Chief Annobil lii Street	0.16
350	Central	Winneba	Eyipe	0.20

NO.	REGION	MUNICIPALITY	ROAD NAME	LENGTH (KM)
351	Central	Winneba	Oyibi Street	0.10
352	Central	Winneba	Penkye Sankor Street	0.32
353	Central	Winneba	Osakam Street	0.54
354	Central	Winneba	Donkoryiem Road	1.94
355	Central	Cape Coast	Degraft Johnson Road	0.05
356	Central	Cape Coast	St. Augustine'S College	1.89
357	Central	Cape Coast	Medical School Road	0.46
358	Central	Kasoa	Kasoa Bawjuase Road	0.58
359	Central	Cape Coast	Ucc Internal Roads	5.16
	Central Total			52.08

EASTERN REGION



31.7KM DUAL-CARRIAGE ROAD FROM KWAFOKROM TO APEDWA ON THE ACCRA-KUMASI HIGHWAY (N6)



MINISTRY OF ROADS & HIGHWAYS

REGION/ACTIVITY	LENGTH (KM)
Eastern	1,109.10
Asphalt Overlay	143.99
Bridge	2No.
Construction	78.00
Gravelling/Regravelling	406.35
Interchange	1No.
Partial Reconstruction	47.58
Reconstruction	67.30
Rehabilitation	84.67
Upgrading/Surfacing	281.21

DETAILS OF COMPLETED PROJECTS BY REGIONS (JANUARY 2017 - DECEMBER 2022)

#	REGION	AGENCY	ACTIVITY	PROJECT DESCRIPTION	LENGTH (KM)	STATUS
151	Eastern	DUR	Asphalt Overlay	Asphaltic Overlay of Selected Roads In the Eastern Region	143.99	Completed
152	Eastern	DUR	Construction	Construction Of Abiriw Town Roads - Lot 22	8.60	Completed
153	Eastern	DUR	Construction	Construction Of Selected Roads In Awukugua Town Roads (5Km) - Lot 21	5.00	Completed
154	Eastern	GHA	Construction	Lot 6: Kwafokrom - Apedwa (Dual carriageway)- Addendum No. 1- North Bound	32.70	Completed
155	Eastern	GHA	Construction	Lot 6: Nsawam - Apedwa Road, Kwafokrom · Apedwa (Dual carriageway) - South Bound	31.70	Completed
156	Eastern	Various	Gravelling/Regravelling	Various	406.35	Completed
157	Eastern	GHA	Partial Reconstruction	Outstanding Works On Partial Reconstruction Of Nsawam - Aburi Km 7 + 400 - 11+ 400	4.00	Completed
158	Eastern	DUR	Partial Reconstruction	Partial Reconstruction Of Apirade - Adukrom Main Road - Lot 23	13.58	Completed
159	Eastern	DUR	Partial Reconstruction	Partial Reconstruction Of Kade Town Roads (5.00Km)	5.00	Completed
160	Eastern	DUR	Partial Reconstruction	Partial Reconstruction Of Selected Roads In Kyebi (10.00Km) - Lot 16	10.00	Completed

#	REGION	AGENCY	ACTIVITY	PROJECT DESCRIPTION	LENGTH (KM)	STATUS
161	Eastern	DUR	Partial Reconstruction	Partial Reconstruction Of Selected Roads In Kyebi - Lot 17	12.40	Completed
162	Eastern	GHA	Reconstruction	Reconstruction Of Asamankese Town Road (1.3Km)	1.30	Completed
163	Eastern	GHA	Reconstruction	Reconstruction Of Kwabeng – Abomosu –Asuom Road (41.40Km) Lot 6	41.20	Completed
164	Eastern	GHA	Reconstruction	Reconstruction Of Osiem – Begoro Road (24.8Km) Lot 5	24.80	Completed
165	Eastern	DUR	Rehabilitation	Rehabilitation Of Selected Roads In Kade (10.00Km) - Lot 14	10.00	Completed
166	Eastern	DFR	Rehabilitation	Akote-Obomofodensua-Asiedu	4.40	Completed
167	Eastern	DUR	Rehabilitation	Rehabilitation Of Akyem Akropong Town Roads (7.50Km) - Lot 27	6.85	Completed
168	Eastern	DUR	Rehabilitation	Rehabilitation Of Amamprobi By - Pass (2.50Km) - Lot 20	2.50	Completed
169	Eastern	GHA	Rehabilitation	Rehabilitation of Apedwa - Bonsu Road	23.00	Completed
170	Eastern	DUR	Rehabilitation	Rehabilitation Of Asamang Tamfoe Town Roads In Atiwa East District - Eastern Region (8.50Km)	6.50	Completed

#	REGION	AGENCY	ACTIVITY	PROJECT DESCRIPTION	LENGTH (KM)	STATUS
171	Eastern	DUR	Rehabilitation	Rehabilitation Of Selected Roads In Atekyem, Koforidua (8.00Km) - Lot 2	15.02	Completed
172	Eastern	DUR	Rehabilitation	Rehabilitation Of Selected Roads In Kade (10.00Km) - Lot 14	6.40	Completed
173	Eastern	DUR	Rehabilitation	Rehabilitation Of Selected Roads In Nkawkaw (10.00Km) - Lot 11	10.00	Completed
174	Eastern	DFR	Upgrading/Surfacing	Dwerebease - Kwahu Fodua -Ph 2	10.00	Completed
175	Eastern	DFR	Upgrading/Surfacing	Dwerebease - Kwahu Fodua Ph 2(Km 9.50 - 19.80) & Dwerebease - Onyemos (5.00 Km) ph 2	15.30	Completed
176	Eastern	DFR	Upgrading/Surfacing	Kwahu Tafo Town Roads & St. Peter'S Shs Ph 2	13.51	Completed
177	Eastern	DFR	Upgrading/Surfacing	Kyebi - Akoko & Others Ph	20.95	Completed
178	Eastern	DFR	Upgrading/Surfacing	Tinkon - Amanfrom	20.25	Completed
179	Eastern	DUR	Upgrading/Surfacing	Upgrading Of Selected Roads In Akwatia Ph. 2 (2.50Km)	3.50	Completed
180	Eastern	DFR	Upgrading/Surfacing	Kwahu Nsaba -Asuboni Rails - Akadewaso - Akoase PH 2	7.00	Completed

#	REGION	AGENCY	ACTIVITY	PROJECT DESCRIPTION	LENGTH (KM)	STATUS
181	Eastern	DFR	Upgrading/Surfacing	Ayirebi - Asabidea Ph.1	6.00	Completed
182	Eastern	DFR	Upgrading/Surfacing	Mangoase - Kukua - Akorabo - Amanhyia PH 1	10.00	Completed
183	Eastern	DFR	Upgrading/Surfacing	Nkatekwan - Obuotumpan	6.70	Completed
184	Eastern	DFR	Upgrading/Surfacing	Nkawkaw - Domeabra - Buabeng - Atibie Jn	14.60	Completed
185	Eastern	DFR	Upgrading/Surfacing	Suhum - Nankese PH 2	10.00	Completed
186	Eastern	DFR	Upgrading/Surfacing	Kwahu Tafo - Miaso	29.50	Completed
187	Eastern	DFR	Upgrading/Surfacing	Bontorase Jn - Bontorase	12.50	Completed
188	Eastern	DFR	Upgrading/Surfacing	Okumanin - Akokoase - Ofoase PH 3	8.70	Completed
189	Eastern	GHA	Upgrading/Surfacing	Nkawkaw - New Abirem	38.00	Completed
190	Eastern	GHA	Upgrading/Surfacing	New Abirem - Ofoasekuma	33.20	Completed

#	REGION	AGENCY	ACTIVITY	PROJECT DESCRIPTION	LENGTH (KM)	STATUS
191	Eastern	GHA	Upgrading/Surfacing	Akyem Awisa Town Roads	16.50	Completed
192	Eastern	GHA	Upgrading/Surfacing	Kuntenase Town Roads	5.00	Completed
193	Eastern	GHA	Bridge	Okwenya Bridge located on the Somanya–Akuse		Substantially Completed
194	Eastern	DFR	Bridge	Akim Mampong – Adasawase		Substantially Completed
195	Eastern	DUR	Partial Reconstruction	Rehabilitation of Selected Roads In Suhum (10.00Km) - Lot 16	2.60	Substantially Completed
	Eastern Total				1109.10	

NO.	REGION	MUNICIPALITY	ROAD NAME	LENGTH (KM)
360	Eastern	Abuakwa South	Kyebi School For The Deaf	1.20
361	Eastern	Abuakwa South	Kuntukunuku St.	0.78
362	Eastern	Abuakwa South	Ofori Atta Avenue	0.56
363	Eastern	Abuakwa South	Nana Dokua Crescent	0.85
364	Eastern	Abuakwa South	Ampabame Link-Aburaso St.	0.21
365	Eastern	Abuakwa South	Dr. J. B. Danquah St.	0.16
366	Eastern	Abuakwa South	Nana Yeboakua Avenue 1	0.43
367	Eastern	Abuakwa South	Nana Yeboakua Avenue 11	0.35
368	Eastern	Abuakwa South	Guggisberg St	0.66
369	Eastern	Abuakwa South	Abontendomhene Avenue	0.43
370	Eastern	Abuakwa South	New Town Avenue	0.75
371	Eastern	Abuakwa South	Abuakwa State College Roads	0.87
372	Eastern	Abuakwa South	Atta Jacobs	0.40
373	Eastern	Abuakwa South	Apapam	0.34
374	Eastern	Abuakwa South	Kyebi Bunso Main	4.66

NO.	REGION	MUNICIPALITY	ROAD NAME	LENGTH (KM)
375	Eastern	New Juaben South	Nana Asafo Adjei	8.10
376	Eastern	New Juaben South	Kenkey Factory-Ercc Junction	1.60
377	Eastern	New Juaben South	Residency-Y&K	1.20
378	Eastern	New Juaben South	Old Estate-Bula Spot	0.75
379	Eastern	New Juaben North	Effiduasi T' Light Ghanas	0.70
380	Eastern	New Juaben South	Gallaway Road	2.00
381	Eastern	ABUAKWA SOUTH	Apedwa Junction - Kyebi Akwadum	10.50
382	Eastern	ABUAKWA SOUTH	Sagyemase - Bunso Junction	10.50
383	Eastern	SUHUM	Nana Kwame Obeng Street	0.59
384	Eastern	SUHUM	Independence High Street	1.56
385	Eastern	SUHUM	Hon. Awuku Darko Street	0.43
386	Eastern	SUHUM	Mce Road	0.04
387	Eastern	BIRIM CENTRAL	Asene - Aboabo Main Road	3.90
388	Eastern	BIRIM CENTRAL	Nana Attafuah Road	2.90
389	Eastern	BIRIM CENTRAL	Dc Kwame Kwakye Avenue	0.88

MINISTRY OF ROADS AND HIGHWAYS
REGIONAL BREAKDOWN OF COMPLETED ASPHALTIC OVERLAYS (2017 -2022)

NO.	REGION	MUNICIPALITY	ROAD NAME	LENGTH (KM)
390	Eastern	BIRIM CENTRAL	Akua Asantewaa lii Avenue	1.13
391	Eastern	BIRIM CENTRAL	Onwona Agyemang Avenue	0.44
392	Eastern	BIRIM CENTRAL	London Link	0.15
393	Eastern	BIRIM CENTRAL	Dr. Akwako Road	0.49
394	Eastern	BIRIM CENTRAL	Residency Road	1.20
395	Eastern	BIRIM CENTRAL	Mttd/Nursing Road (Appiah Asante Road)	0.96
396	Eastern	BIRIM CENTRAL	Osofo Marfo Avenue	1.05
397	Eastern	BIRIM CENTRAL	Kyeremim No.2 Road	0.23
398	Eastern	BIRIM CENTRAL	Birimso Road	1.26
399	Eastern	BIRIM CENTRAL	Mr. Mann Street	0.63
400	Eastern	BIRIM CENTRAL	Market Square Road	0.30
401	Eastern	BIRIM CENTRAL	Twumasi Road	0.37
402	Eastern	BIRIM CENTRAL	Market Link	0.18
403	Eastern	AKUAPEM NORTH	Mamfe - Akropong Road	2.60
404	Eastern	AKUAPEM NORTH	Akropong Station - Pentecost Junction	0.17

NO.	REGION	MUNICIPALITY	ROAD NAME	LENGTH (KM)
405	Eastern	AKUAPEM NORTH	Post Office Road	0.16
406	Eastern	AKUAPEM NORTH	Pentecost Road	0.36
407	Eastern	AKUAPEM NORTH	Pce Link	0.09
408	Eastern	AKUAPEM NORTH	Pce Road	0.49
409	Eastern	AKUAPEM NORTH	Grace Chapel Road	0.26
410	Eastern	AKUAPEM NORTH	School For The Blind Road	0.18
411	Eastern	AKUAPEM SOUTH	Mamfe-Bypass	0.98
412	Eastern	AKUAPEM SOUTH	Osenpon Hotel Road	0.08
413	Eastern	AKUAPEM SOUTH	Kuffuor Street	0.46
414	Eastern	AKUAPEM SOUTH	Greenhill Avenue	0.36
415	Eastern	AKUAPEM SOUTH	Greenhill Avenue Link	0.05
416	Eastern	AKUAPEM SOUTH	Reynolds Drive	0.28
417	Eastern	AKUAPEM SOUTH	Osei-Frempah Link	0.10
418	Eastern	AKUAPEM SOUTH	Aki-Ola Link	0.12
419	Eastern	AKUAPEM SOUTH	Asah-Addo Close	0.04

MINISTRY OF ROADS AND HIGHWAYS
REGIONAL BREAKDOWN OF COMPLETED ASPHALTIC OVERLAYS (2017 - 2022)

NO.	REGION	MUNICIPALITY	ROAD NAME	LENGTH (KM)
420	Eastern	AKUAPEM SOUTH	Asah-Addo Close Link	0.03
421	Eastern	Abuakwa South	Kyebi-Bunso	10.00
422	Eastern	Suhum	Suhum Area Roads	15.00
423	Eastern	Akim Oda	Akim Oda	17.00
424	Eastern	Akwatia	Akwatia	5.00
425	Eastern	Akropong	Akropong Roads	5.00
426	Eastern	Peduase	Peduase	1.50
427	Eastern	Kwabeng	Kwabeng	5.00
428	Eastern	Atiwa West	Anyinam - Kwabeng	12.00
	Eastern Total			143.99

GREATER-ACCRA REGION



POKUASE INTERCHANGE (4-Tier Interchange)



TEMA MOTORWAY INTERCHANGE



OTANOR TO SCHOOL JUNCTION ROAD



age 91 of 251

MINISTRY OF ROADS & HIGHWAYS

REGION/ACTIVITY	LENGTH (KM)
Greater Accra	1,667.30
Asphalt Overlay	971.08
Bridge	3No.
Construction	2.00
Gravelling/Regravelling	524.93
Interchange	3No.
Partial Reconstruction	13.70
Reconstruction	11.10
Rehabilitation	57.51
Resealing	50.02
Upgrading/Surfacing	36.97

DETAILS OF COMPLETED PROJECTS BY REGIONS (JANUARY 2017 - DECEMBER 2022)

#	REGION	AGENCY	ACTIVITY	PROJECT DESCRIPTION	LENGTH (KM)	STATUS
196	Greater Accra	DUR	Asphalt Overlay	Asphaltic Overlay of Selected Roads In the Greater Accra Region	971.08	Completed
197	Greater Accra	GHA	Construction	Construction Of Access, Diverging And Merging Lanes To The Cash Processing Centre In Accra At The General Services Complex, Spintex Road	1.00	Completed
198	Greater Accra	GHA	Construction	The Project For Improvement Of Ghanaian Corridors (Grade Separation Of Tema Intersection In Tema)	1.00	Completed
199	Greater Accra	Various	Gravelling/Regravelling	Various	524.93	Completed
200	Greater Accra	GHA	Interchange	Construction of the Motorway Roundabout Phase 1		Completed
201	Greater Accra	DUR	Interchange	Obetsebi Lamptey Interchange Phase 1		Completed
202	Greater Accra	DUR	Interchange	Pokuase Interchange		Completed
203	Greater Accra	DUR	Partial Reconstruction	Partial Reconstruciton Of 2Nd 3Rd And 6Th Adote Obuor Roads - Ablekuma Central	1.20	Completed
204	Greater Accra	DUR	Partial Reconstruction	Partial Reconstruction Of Tantra Hill Area Roads	1.40	Completed
205	Greater Accra	DUR	Partial Reconstruction	Partial Reconstruction Of Palace Link-Martei Gidigoro Street (3Km)	1.00	Completed

#	REGION	AGENCY	ACTIVITY	PROJECT DESCRIPTION	LENGTH (KM)	STATUS
206	Greater Accra	DUR	Partial Reconstruction	Partial Reconstruction Of Selected Roads In Greater Accra Region	8.50	Completed
207	Greater Accra	DUR	Partial Reconstruction	Partial Reconstruction Of Spot M - Tantra Hill Road	1.60	Completed
208	Greater Accra	DUR	Reconstruction	Reconstruction Of Agbogba Village Area Roads	3.00	Completed
209	Greater Accra	DUR	Reconstruction	Reconstruction Of Aviation Road, Adenta	3.60	Completed
210	Greater Accra	DUR	Reconstruction	Reconstruction Of Otanor-School Junction Road	4.50	Completed
211	Greater Accra	DUR	Rehabilitation	Local Roads In Pokuase	12.00	Completed
212	Greater Accra	DUR	Rehabilitation	Rehabiliation Of Kasser Valley Road - Taifa	1.20	Completed
213	Greater Accra	DUR	Rehabilitation	Rehabilitation Of Agape High Street And Selected Roads In Gbawe Top Base	3.00	Completed
214	Greater Accra	DUR	Rehabilitation	Rehabilitation Of Annan,Ampare And Agbesi Close Roads In Ashaiman	1.50	Completed
215	Greater Accra	DUR	Rehabilitation	Rehabilitation Of Boundary Road Extension - Spintex Road - Phase 2	0.85	Completed

	ED PROJECTS - ALL REGION					
#	REGION	AGENCY	ACTIVITY	PROJECT DESCRIPTION	LENGTH (KM)	STATUS
216	Greater Accra	DUR	Rehabilitation	Rehabilitation Of Community 6 And 10 And Stadium Area Roads, Tema	2.00	Completed
217	Greater Accra	DUR	Rehabilitation	Rehabilitation Of Jerusalem Road, Ningo Prampram	1.50	Completed
218	Greater Accra	DUR	Rehabilitation	Rehabilitation Of Kwabenya Roundabout - Taifa Area Roads	6.90	Completed
219	Greater Accra	DUR	Rehabilitation	Rehabilitation Of Kwashiebu Area Roads (3.10Km)	3.70	Completed
220	Greater Accra	DUR	Rehabilitation	Rehabilitation Of Lormnava Asafoatse Street	1.20	Completed
221	Greater Accra	DUR	Rehabilitation	Rehabilitation Of Lormnava Links 1 & 2	1.00	Completed
222	Greater Accra	DUR	Rehabilitation	Rehabilitation Of Mambo Road, Sowutuom (1.20Km)	1.20	Completed
223	Greater Accra	DUR	Rehabilitation	Rehabilitation Of Papao Area Roads (2.00Km)	2.00	Completed
224	Greater Accra	DUR	Rehabilitation	Rehabilitation Of Selected Roads Around Peace And Love Hospital And Community 16 Junction To Resolve Hospital, Spintex (6.20Km)	2.40	Completed
225	Greater Accra	DUR	Rehabilitation	Rehabilitation Of Selected Roads In Oyarifa	1.80	Completed

#	REGION	AGENCY	ACTIVITY	PROJECT DESCRIPTION	LENGTH (KM)	STATUS
226	Greater Accra	DUR	Rehabilitation	Rehabilitation Of Selected Roads In Tema Comm. 12	6.50	Completed
227	Greater Accra	DUR	Rehabilitation	Rehabilitation Of Yellow House Road, Agape-Gbawe (1.40Km) - Phase 5	1.40	Completed
228	Greater Accra	DUR	Rehabilitation	Rehabilitation Works Along Malalac Miginyowa Road	1.10	Completed
229	Greater Accra	DUR	Rehabilitation	Rehabilitation Works Along Nii Boye Avenue, Westlands (0.86Km)	0.86	Completed
230	Greater Accra	DUR	Rehabilitation	Rehabilitation Works On Market To Pentecost University Road Phase 1	1.10	Completed
231	Greater Accra	DUR	Rehabilitation	Rehablitation Of Ecomog Road And Extension (12.8Km)- Accra	2.80	Completed
232	Greater Accra	DUR	Resealing	Resealing Of Selected Roads In La, Cantonments And Nyaniba Estates	21.00	Completed
233	Greater Accra	DUR	Resealing	Resealing Of Selected Roads In Accra (10.00Km) - Lot 2	9.20	Completed
234	Greater Accra	DUR	Resealing	Resealing Of Selected Roads In Osu Ringway Estates, Kaa Dzaano Etc	14.00	Completed
235	Greater Accra	DUR	Resealing	Surfacing Of Selected Roads In Ablekuma Central	5.82	Completed

#	REGION	AGENCY	ACTIVITY	PROJECT DESCRIPTION	LENGTH (KM)	STATUS
236	Greater Accra	GHA	Upgrading/Surfacing	Surface Dressing On Internal Roads Within Adjiringanor Township (Around Hilton View Hotel) - Lot 1 - 7	0.19	Completed
237	Greater Accra	GHA	Upgrading/Surfacing	Surface Dressing On Internal Roads Within Adjiringanor Township (Around Hilton View Hotel) - Lot 2	0.83	Completed
238	Greater Accra	DUR	Upgrading/Surfacing	Upgrading Of Ashiyie New Town To Ashiaman Road Ph. 2	1.20	Completed
239	Greater Accra	DUR	Upgrading/Surfacing	Upgrading Of Little Rose Nanakrom Last Stop Road	1.60	Completed
240	Greater Accra	DUR	Upgrading/Surfacing	Upgrading Of Madina Estate Tatana And Nkwantanang Area Roads	2.00	Completed
241	Greater Accra	DUR	Upgrading/Surfacing	Upgrading Of Oyarifa Area Roads Near Special Ice Factory	2.20	Completed
242	Greater Accra	DUR	Upgrading/Surfacing	Upgrading Of Powerland-Sakora Road, Madina, Ph.3	0.75	Completed
243	Greater Accra	DUR	Upgrading/Surfacing	Upgrading Of Selected Roads In Community 12, Tema	1.20	Completed
244	Greater Accra	DFR	Upgrading/Surfacing	Ahwiam - Dodowa - Kwafo	15.00	Completed
245	Greater Accra	DUR	Bridge	Bridge located at Community 19- Klagon.		Substantially Completed

#	REGION	AGENCY	ACTIVITY	PROJECT DESCRIPTION	LENGTH (KM)	STATUS
246	Greater Accra	DUR	Bridge	Bridge located at Taifa- Dome.		Substantially Completed
247	Greater Accra	DUR	Upgrading/Surfacing	Upgrading Of Amarhia Zongo Area Roads (4.50KM)	4.50	Completed
248	Greater Accra	DUR	Upgrading/Surfacing	Upgrading of Amrahia New Town Area Roads (3.0km)	3.00	Completed
249	Greater Accra	DUR	Rehabilitation	Rehabilitation of Dze Ayor Area Roads (1.50km)	1.50	Completed
250	Greater Accra	DUR	Upgrading/Surfacing	Upgrading of Amrahia Zongo Area Roads	4.50	Completed
251	Greater Accra	DUR	Bridge	Bridge located at Community 12- Klagon		Substantially Completed
	Greater Accra Total				1667.30	

NO.	REGION	MUNICIPALITY	ROAD NAME	LENGTH (KM)
429	Greater Accra	Ayawaso West Wuogon	Abdul Diuof Street	0.25
430	Greater Accra	Ayawaso West Wuogon	Oku Street	1.75
431	Greater Accra	Adenta	Doku Road	0.94
432	Greater Accra	Adenta	Ritz To Botwe Road	0.34
433	Greater Accra	Okaikoi	Abeka Lapaz Road	2.99
434	Greater Accra	Accra Metropolitan Area	Dadeban Link	0.28
435	Greater Accra	Accra Metropolitan Area	Oburon Street	0.19
436	Greater Accra	Accra Metropolitan Area	Annanu Kpenten Street	0.43
437	Greater Accra	Accra Metropolitan Area	Flint Street	0.26
438	Greater Accra	Accra Metropolitan Area	Abotia Link	0.33
439	Greater Accra	Accra Metropolitan Area	Dadeban Road	3.25
440	Greater Accra	Accra Metropolitan Area	Ring Road	5.73
441	Greater Accra	Accra Metropolitan Area	Isaac Dodoo Street	0.60
442	Greater Accra	Accra Metropolitan Area	Odoi Yeboah Crescent	0.24
443	Greater Accra	Accra Metropolitan Area	Stephen Amartey Street	0.40

NO.	REGION	MUNICIPALITY	ROAD NAME	LENGTH (KM)
444	Greater Accra	Accra Metropolitan Area	Odoi Yeboah Street	0.30
445	Greater Accra	Tema West	Community 18	0.57
446	Greater Accra	Ashaiman	Lebanon Junction / Frafra Market - Sikafobantem	0.71
447	Greater Accra	Tema	Africa Unity Road (From Road 51 To Meridian Road)	2.55
448	Greater Accra	Tema	Road 51 (From Lumumber Drive To Baba Yara Road)	4.29
449	Greater Accra	Tema	Aggrey Road (A-Lang Road) (From Road 51 To African Unity Road)	1.44
450	Greater Accra	Tema	Lumumba Drive (From Road 51 To African Unity Road)	1.89
451	Greater Accra	Tema	Aviation Road (From P.V Obeng Roundabout To Vra Estate)	0.81
452	Greater Accra	Tema	Salifu Dagati Link (From Lumunba Drive To Community 5 Market Area)	1.24
453	Greater Accra	Tema	Community 5 Market Area Road (From Comm. 5 Market Area To Armattoe St.)	0.79
454	Greater Accra	Tema	Rev. Dagadu St./ Obersebi Lamptey/Nana Prempeh Street/ Rev. Fiawoo St./ Odoi Akyem St./ Pag. Crant Road (From Armatton St. To	2.05
455	Greater Accra	Tema	Community 11 Basic School Compleex Rd. (From 5Th Ave. To 6Th Ave.)	1.12
456	Greater Accra	Tema	Com. 12 lcgc Road/ Adzei-Ago Ave. (6Th Avenue To Close To Motorway)	1.31
457	Greater Accra	Tema	6Th Avenue Rd. (From Harbour Rd. To Thirdes Ave.)	2.78
458	Greater Accra	Tema	5Th Avenue Rd. (From Harbour Rd. To Community 10/11, Owor Junction)	2.08

NO.	REGION	MUNICIPALITY	ROAD NAME	LENGTH (KM)
459	Greater Accra	Tema	4Th Avenue Rd. (Hermann Gmeiner Rd) (From Hospital Rd. To Tsinae-Agbe/Comm. 10 Rd.)	1.77
460	Greater Accra	Tema	3Rd Avenue Rd. (From Hospital Road To Aponkye Clinic)	1.30
461	Greater Accra	Tema	Armattoe Street (From Comm. 5 Market Area To Obetsebi Lamptey St.)	0.91
462	Greater Accra	Tema	Aponkye Clinic Road (From Comm. 5 Market Area/ Armattoe St. To 3Rd Avenue Rd)	0.81
463	Greater Accra	Tema	Halcrow Road (From Salifu Dagati Rd. To Aggrey Rd.)	0.85
464	Greater Accra	Tema	Bbc Loop / Station Rd. (Lumumba Rd. To Lumumba Road)	0.87
465	Greater Accra	Tema	Thirdes Roads (From Close To Motorway Rama Road)	1.30
466	Greater Accra	Tema	Rama Road (From Thirdes Rd. To Community 11 Basic School Rd. Complex)	1.02
467	Greater Accra	Tema	Aggrey Road Link (From Aggrey Rd. To Lumumba Drive)	0.57
468	Greater Accra	Tema	(From Hospital Road To Community 11 Basic	0.85
469	Greater Accra	Tema	Ecg/ Cold Room Roads (From Vra Estate To African Unity Road)	0.80
470	Greater Accra	Tema	Rotary Club	0.02
471	Greater Accra	Tema	Cemetery Road	1.03
472	Greater Accra	Tema	Cemetery Link	0.37
473	Greater Accra	Tema	5Th Avenue - Hermann Gmeiner Road	0.77

MINISTRY OF ROADS AND HIGHWAYS	
REGIONAL BREAKDOWN OF COMPLETED ASPHALTIC OVERLAYS (2017 -2022)	

NO.	REGION	MUNICIPALITY	ROAD NAME	LENGTH (KM)
474	Greater Accra	Tema	Mama Wendys Street	0.42
475	Greater Accra	Tema	Redemption Valley Road	0.82
476	Greater Accra	Tema	Rev Dagadu Street	0.73
477	Greater Accra	Tema	Hospital Link Road Extension	0.85
478	Greater Accra	Tema	Golden Dragon Road	0.67
479	Greater Accra	Tema	Section Of 6Th Avenue Service Road	0.51
480	Greater Accra	Tema	First Sos Link Road	0.67
481	Greater Accra	Tema	Sos Extension	0.34
482	Greater Accra	Tema	Cold Room Road Extension I	0.31
483	Greater Accra	Tema	Cold Room Extension li	0.27
484	Greater Accra	Tema	Ghpa Clinic Road	0.42
485	Greater Accra	Tema	Prono Street	0.45
486	Greater Accra	Tema	Emmanuel Quist Road	0.39
487	Greater Accra	Tema	Afram Motors	0.42
488	Greater Accra	North Industrial Area	Otublohum Road	1.24

NO.	REGION	MUNICIPALITY	ROAD NAME	LENGTH (KM)
489	Greater Accra	North Industrial Area	Abotia Street	0.33
490	Greater Accra	North Industrial Area	Musili Ln	0.39
491	Greater Accra	North Industrial Area	Anomantu Street	0.86
492	Greater Accra	North Industrial Area	Avenor Street	0.24
493	Greater Accra	North Industrial Area	Toyitso Street	0.06
494	Greater Accra	North Industrial Area	Awudome Road	0.97
495	Greater Accra	North Industrial Area	Bubuashie Road	0.85
496	Greater Accra	North Industrial Area	Dantu Avenue	0.52
497	Greater Accra	North Industrial Area	Azumah Nelson Road	0.36
498	Greater Accra	North Industrial Area	Feo Oyeo Road	0.65
499	Greater Accra	North Industrial Area	Odaw Avenue	0.56
500	Greater Accra	North Industrial Area	Orgle Road	1.61
501	Greater Accra	Ga East	Norway Taifa Road	0.70
502	Greater Accra	Ga East	Christo Asafo Link 1	0.20
503	Greater Accra	Ga East	Christo Asafo Link	1.27

NO.	REGION	MUNICIPALITY	ROAD NAME	LENGTH (KM)
504	Greater Accra	Ga East	Taifa Burkina Road	0.45
505	Greater Accra	Ga East	Gye Nyame Link	0.38
506	Greater Accra	Ga East	Gye Nyame Street	0.70
507	Greater Accra	Ga East	Gye Nyame Road	0.31
508	Greater Accra	Ga East	Gye Nyame Road Extension	0.67
509	Greater Accra	Ga East	Israel King Of Jews Road	1.33
510	Greater Accra	Ga East	Israel King Of Jews Link	0.23
511	Greater Accra	Ga East	Christo Asafo Extension	0.47
512	Greater Accra	Ayawaso West Wuogon	Augustus Akumuni Street	1.45
513	Greater Accra	Ayawaso West Wuogon	Nii Amaah Ollenu Close	0.17
514	Greater Accra	Ablekuma Central	Abossey Okai Area Roads	6.50
515	Greater Accra	Tema	Klagon Road	2.21
516	Greater Accra	Ayawaso West Wuogon	Aggrey Street (Gimpa Road)	3.41
517	Greater Accra	Accra Metropolitan Area	Mantse - Boir Street	1.20
518	Greater Accra	Accra Metropolitan Area	Nii Asare Ayittey Road	0.93

NO.	REGION	MUNICIPALITY	ROAD NAME	LENGTH (KM)
519	Greater Accra	Accra Metropolitan Area	Eduardo Mohdlana Road	1.18
520	Greater Accra	North Industrial Area	Palace Street	2.03
521	Greater Accra	North Industrial Area	Second Palace Link	0.58
522	Greater Accra	Accra Metropolitan Area	Oblogo Road	3.29
523	Greater Accra	Ayawaso East	Boundary Road	1.38
524	Greater Accra	Accra Metropolitan Area	Ga- Mantse Palace Roads	0.23
525	Greater Accra	Ga East	Kisseman Road	6.60
526	Greater Accra	Ga East	Kwabenya Roundabout - Ashongman Estates	4.90
527	Greater Accra	Ga East	Abum Junction - Ashongman Estates	1.72
528	Greater Accra	Ga East	Dome-St Johns Link	0.19
529	Greater Accra	Ga East	Musuku Roundabout To Kwabenya	0.79
530	Greater Accra	Ga East	Lawson Street	0.26
531	Greater Accra	Ayawaso West Wuogon	Yooyi Lane	0.63
532	Greater Accra	Ayawaso West Wuogon	Continental Crescent	0.14
533	Greater Accra	Ayawaso West Wuogon	Ameda Street	0.36

NO.	REGION	MUNICIPALITY	ROAD NAME	LENGTH (KM)
534	Greater Accra	Ayawaso West Wuogon	Tesano Crescent	0.59
535	Greater Accra	Ayawaso West Wuogon	Onyasia Crescent	0.52
536	Greater Accra	Ayawaso West Wuogon	Үооуі Loop	0.43
537	Greater Accra	Ayawaso West Wuogon	J.B. Donkoh Close	0.34
538	Greater Accra	Ayawaso West Wuogon	South Ridge Street	0.50
539	Greater Accra	Ayawaso West Wuogon	North Ridge Street	0.65
540	Greater Accra	Ayawaso West Wuogon	Continental Road	0.49
541	Greater Accra	Ayawaso West Wuogon	Onyasia Close	0.05
542	Greater Accra	Ayawaso West Wuogon	Nii Nortey Nyanchi Street	0.33
543	Greater Accra	Ayawaso West Wuogon	Nii Adjin Abola Tettey Street	0.33
544	Greater Accra	Ayawaso West Wuogon	Osu Badu Link	0.30
545	Greater Accra	Ayawaso West Wuogon	Alhaji Sulley	0.45
546	Greater Accra	Ayawaso West Wuogon	Onyakle Street	1.98
547	Greater Accra	Ayawaso West Wuogon	Manhia Street	0.61
548	Greater Accra	Ayawaso West Wuogon	Ashiakle Street	0.17

NO.	REGION	MUNICIPALITY	ROAD NAME	LENGTH (KM)
549	Greater Accra	Ayawaso West Wuogon	Ablemkpe Road	0.55
550	Greater Accra	Ayawaso West Wuogon	Swaniker Street	1.90
551	Greater Accra	Ayawaso West Wuogon	Santana Street	0.63
552	Greater Accra	Ayawaso West Wuogon	Trotro Street	1.16
553	Greater Accra	Ayawaso West Wuogon	Nii Noi Kwame Street	1.06
554	Greater Accra	Ayawaso West Wuogon	Dzorwulu Crescent	0.58
555	Greater Accra	Ayawaso West Wuogon	Brown Link	0.16
556	Greater Accra	Ayawaso West Wuogon	Nii Nortey Quarshie Street	0.37
557	Greater Accra	Ayawaso West Wuogon	Odotei Tsui Stree	0.74
558	Greater Accra	Ayawaso West Wuogon	Awuku Nfeni Street	0.24
559	Greater Accra	Ayawaso West Wuogon	Tetteh Kwei Street	0.13
560	Greater Accra	Ayawaso West Wuogon	Nii Kwabena Bonnie Street	0.51
561	Greater Accra	Ayawaso West Wuogon	Blohum Road	0.63
562	Greater Accra	Ayawaso West Wuogon	Kenlte Mble Street	0.09
563	Greater Accra	Ayawaso West Wuogon	Efua Sutherland Road	0.32

NO.	REGION	MUNICIPALITY	ROAD NAME	LENGTH (KM)
564	Greater Accra	Ayawaso West Wuogon	Bia Street	0.22
565	Greater Accra	Ablekuma West	Carl Reindoff Street	0.89
566	Greater Accra	Ablekuma West	27Th Street	0.71
567	Greater Accra	Ablekuma West	Sankofa Avenue	0.22
568	Greater Accra	Ablekuma West	Sorghum Street	0.14
569	Greater Accra	Ablekuma West	Church Street	0.48
570	Greater Accra	Ablekuma West	Gye Nyame Street	0.65
571	Greater Accra	Ablekuma West	Nyonmotso Street	0.18
572	Greater Accra	Ablekuma West	Poultry Farm Road	0.88
573	Greater Accra	Ablekuma West	Aliu Mahama Street	1.98
574	Greater Accra	Ablekuma West	Akwei Onufu Gbortsui	0.89
575	Greater Accra	Ablekuma West	Attoh Street	0.34
576	Greater Accra	Ablekuma West	Kaaklo Street	0.14
577	Greater Accra	Ablekuma West	Oblongo Street	0.46
578	Greater Accra	Ablekuma West	Ataa Adoko Street	0.63

MINISTRY OF ROADS AND HIGHWAYS
REGIONAL BREAKDOWN OF COMPLETED ASPHALTIC OVERLAYS (2017 - 2022)

NO.	REGION	MUNICIPALITY	ROAD NAME	LENGTH (KM)
579	Greater Accra	Ablekuma West	Akpaki Street	0.30
580	Greater Accra	Ablekuma West	Dansoman Road	1.16
581	Greater Accra	Adenta	Ashally Botwe Main Road (3Rd Gate To School Junction)	2.50
582	Greater Accra	ADENTA	Lakeside Road	1.50
583	Greater Accra	Okaikoi	Brenya Link	0.18
584	Greater Accra	Okaikoi	Westloop Street	1.23
585	Greater Accra	Okaikoi	Ahene Wukpa Street	0.32
586	Greater Accra	Okaikoi	Spiderbird Street	0.30
587	Greater Accra	Okaikoi	Sunbird Street	0.41
588	Greater Accra	Okaikoi	Justice D.F. Annan Street	0.34
589	Greater Accra	Okaikoi	Road Behind Mizpah International	0.23
590	Greater Accra	Okaikoi	Akpaki Street	0.27
591	Greater Accra	Okaikoi	Bobo Link	0.12
592	Greater Accra	Okaikoi	Bobo Street	0.58
593	Greater Accra	Okaikoi	Saxel Street	0.70

MINISTRY OF ROADS AND HIGHWAYS
REGIONAL BREAKDOWN OF COMPLETED ASPHALTIC OVERLAYS (2017 -2022)

NO.	REGION	MUNICIPALITY	ROAD NAME	LENGTH (KM)
594	Greater Accra	Okaikoi	Brenya Link 2	0.13
595	Greater Accra	Okaikoi	Okuja Avenue	0.36
596	Greater Accra	Okaikoi	Kobla Nelson Street	0.39
597	Greater Accra	Okaikoi	Nomo Kojo Link	0.19
598	Greater Accra	Okaikoi	Nomo Ayika Street	0.09
599	Greater Accra	Okaikoi	Botoku Street	0.11
600	Greater Accra	Okaikoi	Achimota School	7.60
601	Greater Accra	Accra Metropolitan Area	Agbogbloshie Market Road	2.50
602	Greater Accra	Accra Metropolitan Area	Kaneshie Marketarea Roads	5.50
603	Greater Accra	Katamanso	Katamanso Nanakrom	0.85
604	Greater Accra	La Dadekotopon	Labone Area Roads	3.90
605	Greater Accra	La Dadekotopon	Joseph Bronz Tito	1.50
606	Greater Accra	La Nkwantanang Madina	Trinity Seminary	2.50
607	Greater Accra	La Nkwantanang Madina	Presbytarian Boys' Secnior High School	1.00
608	Greater Accra	Ayawaso Central	Plant Pool Rd	0.78

MINISTRY OF ROADS AND HIGHWAYS	
REGIONAL BREAKDOWN OF COMPLETED ASPHALTIC OVERLAYS (2017 -2022)	

NO.	REGION	MUNICIPALITY	ROAD NAME	LENGTH (KM)
609	Greater Accra	Ayawaso Central	Seth Koranteng St	0.75
610	Greater Accra	Ayawaso Central	Black Hoop Ln To Dr Opokku St	0.16
611	Greater Accra	Ayawaso Central	Black Meteors Lp	0.26
612	Greater Accra	Ayawaso Central	Brick Close	0.13
613	Greater Accra	Ayawaso Central	Quaye Mensah/Kasu	0.54
614	Greater Accra	Ayawaso Central	D. K Poison	0.33
615	Greater Accra	Ayawaso Central	Kadisi English St	0.19
616	Greater Accra	Ayawaso Central	Mohamed Issaka St.	0.16
617	Greater Accra	Ayawaso Central	Abola St	0.34
618	Greater Accra	Ayawaso Central	Gbon Ln	0.16
619	Greater Accra	Ayawaso Central	Sheik Nuhu Shaributu St	0.74
620	Greater Accra	Ayawaso Central	Kinka Lane	0.19
621	Greater Accra	Ayawaso Central	Odonkor St.	0.65
622	Greater Accra	Ayawaso Central	Honourable'S Residence	0.55
623	Greater Accra	Ayawaso Central	Nii Tetteh Ankamah St	0.30

MINISTRY OF ROADS AND HIGHWAYS
REGIONAL BREAKDOWN OF COMPLETED ASPHALTIC OVERLAYS (2017 -2022)

NO.	REGION	MUNICIPALITY	ROAD NAME	LENGTH (KM)
624	Greater Accra	Ayawaso Central	Akotex St	0.31
625	Greater Accra	Ayawaso Central	Nuumo Ayitey Kobla	0.98
626	Greater Accra	Ayawaso Central	Foster	0.43
627	Greater Accra	Ayawaso Central	Market Road	0.58
628	Greater Accra	Ayawaso Central	Susu Bribi St.	0.12
629	Greater Accra	Ayawaso Central	Ayikai Gboza St	0.29
630	Greater Accra	Ayawaso Central	Kotoko St.	0.27
631	Greater Accra	Ayawaso Central	Black Stick Ln/Black Star St	0.83
632	Greater Accra	Ayawaso Central	Alajo Crossing /Plant Pool Rd	0.13
633	Greater Accra	Ayawaso Central	Black Challenge Street	0.20
634	Greater Accra	Ayawaso Central	Dr. Opoku Street	0.87
635	Greater Accra	Ayawaso Central	Black Satellite St	0.27
636	Greater Accra	Ayawaso Central	Alajo Road	0.34
637	Greater Accra	Ayawaso Central	Robert Mensah/Christ Bryant St	0.79
638	Greater Accra	Ayawaso Central	Akushie Street	0.72

MINISTRY OF ROADS AND HIGHWAYS	
REGIONAL BREAKDOWN OF COMPLETED ASPHALTIC OVERLAYS (2017 -2022)	

NO.	REGION	MUNICIPALITY	ROAD NAME	LENGTH (KM)
639	Greater Accra	Ayawaso Central	Nii Banfo Lane	0.14
640	Greater Accra	Ayawaso Central	Nii Noi Thompson/Mfum Lane	0.20
641	Greater Accra	Ayawaso Central	Star Road	0.15
642	Greater Accra	Ayawaso Central	Mojawe Street	0.28
643	Greater Accra	Ga Central	Santa Maria Sowuotom Road	3.50
644	Greater Accra	Tema West Municipal	1St Link Chapel Square, Sakumono	0.12
645	Greater Accra	Tema West Municipal	2Nd Link Chapel Square, Sakumono	0.23
646	Greater Accra	Tema West Municipal	3Rd Link Chapel Square, Sakumono	0.32
647	Greater Accra	Tema West Municipal	4Th Link Chapel Square, Sakumono	0.38
648	Greater Accra	Tema West Municipal	Friday'S Road 'A', Sakumono	0.23
649	Greater Accra	Tema West Municipal	Friday'S Road 'B', Sakumono	0.20
650	Greater Accra	Tema West Municipal	Friday'S Road 'C', Sakumono	0.20
651	Greater Accra	Tema West Municipal	Friday'S Road 'D', Sakumono	0.35
652	Greater Accra	Tema West Municipal	Friday'S Road 'E', Sakumono	0.22
653	Greater Accra	Tema West Municipal	Friday'S Road 'F', Sakumono	0.30

MINISTRY OF ROADS AND HIGHWAYS
REGIONAL BREAKDOWN OF COMPLETED ASPHALTIC OVERLAYS (2017 -2022)

NO.	REGION	MUNICIPALITY	ROAD NAME	LENGTH (KM)
654	Greater Accra	Tema West Municipal	Friday'S Road '1', Sakumono	0.28
655	Greater Accra	Tema West Municipal	Friday'S Road '2', Sakumono	0.15
656	Greater Accra	Tema West Municipal	Friday'S Road '21', Sakumono	0.11
657	Greater Accra	Tema West Municipal	Friday'S Road '3', Sakumono	0.28
658	Greater Accra	Tema West Municipal	Friday'S Road '4', Sakumono	0.16
659	Greater Accra	Tema West Municipal	Fridays Road 4 - Lhs , Sakumono	0.05
660	Greater Accra	Tema West Municipal	Fridays Road 4 - Rhs, Sakumono	0.05
661	Greater Accra	Tema West Municipal	Friday'S Road '5', Sakumono	0.11
662	Greater Accra	Tema West Municipal	Friday'S Road '6', Sakumono	0.16
663	Greater Accra	Tema West Municipal	Friday'S Road '7', Sakumono	0.21
664	Greater Accra	Tema West Municipal	Friday'S Road '9', Sakumono	0.25
665	Greater Accra	Tema West Municipal	Friday'S Road '12', Sakumono	0.28
666	Greater Accra	Tema West Municipal	Friday'S Road '13',Sakumono	0.17
667	Greater Accra	Tema West	Broadway - Mp'S Flats Link Road	0.30
668	Greater Accra	Tema West	Broadway - Ssnit/ Ashiaman Road	0.38

NO.	REGION	MUNICIPALITY	ROAD NAME	LENGTH (KM)
669	Greater Accra	Tema West	Ashiaman Rd Junc To Celebrity	1.17
670	Greater Accra	Tema West	Vivian Farm To Nthc Road	1.23
671	Greater Accra	Tema West	Eagles Place Road	0.37
672	Greater Accra	Tema West	Vulcanizer Road To Comm. 14 Police Station Road	0.40
673	Greater Accra	Tema West	Eagles Place Link 1	0.09
674	Greater Accra	Tema West	Trust Clinic Road	0.42
675	Greater Accra	Tema West	Mp'S Flat Road (Corpus Christi Church Link)	0.25
676	Greater Accra	Tema West	Fountain Head Christian School	0.19
677	Greater Accra	Tema West	Shalom Spot Road	0.65
678	Greater Accra	Tema West	Baptist Road	0.33
679	Greater Accra	Tema West	Site 14 Road	0.11
680	Greater Accra	Tema West	Pentecost-Jubail Link	0.73
681	Greater Accra	Tema West	Jubail Village Road	0.33
682	Greater Accra	Tema West	Sakumono Urban Lodge Rd 1	0.18
683	Greater Accra	Tema West	Sakumono Urban Lodge Rd 2	0.18

MINISTRY OF ROADS AND HIGHWAYS
REGIONAL BREAKDOWN OF COMPLETED ASPHALTIC OVERLAYS (2017 -2022)

NO.	REGION	MUNICIPALITY	ROAD NAME	LENGTH (KM)
684	Greater Accra	Tema West	Community 16 - Icgc Area Roads	2.20
685	Greater Accra	Okaikoi North	Achimota Area Roads	7.60
686	Greater Accra	LANMA	North Legon Area Roads	3.50
687	Greater Accra	Okaikoi Central	Tesano	6.90
688	Greater Accra	Okaikoi Central	Dzorwulu Area Roads	13.30
689	Greater Accra	Okaikoi Central	Abelemkpe Area Roads	10.28
690	Greater Accra	Adenta	Ashalley Botwey & Lakeside	4.00
691	Greater Accra	ККМА	Katamanso	0.85
692	Greater Accra	Ayawaso Central	Roman Ridge	5.73
693	Greater Accra	Ayawaso Central	Ayawaso Area Roads	22.44
694	Greater Accra	Ayawaso Central	Agbogbloshie	1.90
695	Greater Accra	LADMA	Labone	1.90
696	Greater Accra	Okaikoi North	Kwashieman Ofankor	9.50
697	Greater Accra	Okaikoi North	Abc (Achimota)	0.70
698	Greater Accra	Tema	Tema	9.50

MINISTRY OF ROADS AND HIGHWAYS
REGIONAL BREAKDOWN OF COMPLETED ASPHALTIC OVERLAYS (2017 - 2022)

NO.	REGION	MUNICIPALITY	ROAD NAME	LENGTH (KM)
699	Greater Accra	Tema	Baatsona (Nungua)	3.00
700	Greater Accra	Accra Central	Supreme Court	1.80
701	Greater Accra	Korle Klotey	Shiashie	0.30
702	Greater Accra	Ladadekotopon	Burma Camp	10.40
703	Greater Accra	Ablekuma Central	Korle Bu	5.00
704	Greater Accra	Korle Klotey	Chraj	0.40
705	Greater Accra	Korle Klotey	Ghana Road Safety	0.10
706	Greater Accra	Korle Klotey	Selected Roads In Scs	4.50
707	Greater Accra	Korle Klotey	Gbawe Zero House Road	1.70
708	Greater Accra	Korle Klotey	Bintin Crescent	2.30
709	Greater Accra	Korle Klotey	Kwaakwaalobile Street	4.78
710	Greater Accra	Korle Klotey	Amakwateng Crescent	1.20
711	Greater Accra	Korle Klotey	Amakwateng Street	3.45
712	Greater Accra	Korle Klotey	Ashimpa Street/Nokofio Crescent	5.18
713	Greater Accra	Korle Klotey	Oshipi Street	1.13

MINISTRY OF ROADS AND HIGHWAYS
REGIONAL BREAKDOWN OF COMPLETED ASPHALTIC OVERLAYS (2017 - 2022)

NO.	REGION	MUNICIPALITY	ROAD NAME	LENGTH (KM)
714	Greater Accra	Korle Klotey	Amanda Close	1.44
715	Greater Accra	Ablekuma North	Eyen Close	0.68
716	Greater Accra	Ablekuma North	Gorgormi Close	1.15
717	Greater Accra	Ablekuma North	Gnawie Link	0.85
718	Greater Accra	Ablekuma North	Ekuegben Street	2.43
719	Greater Accra	Ablekuma North	Mantse Street	2.07
720	Greater Accra	Ablekuma North	Asafoianye Ameley Street	2.91
721	Greater Accra	Ablekuma North	Akwashong Boi Street	2.29
722	Greater Accra	Ablekuma North	Asaoiates Adja Street	1.04
723	Greater Accra	Ablekuma North	Nii Teiko Div Street	6.41
724	Greater Accra	Ablekuma North	Namo Ale Street	2.53
725	Greater Accra	Ablekuma North	Obonu Street	5.46
726	Greater Accra	Ablekuma North	R.D.Ampaw Street	2.99
727	Greater Accra	Ablekuma North	Obadzen Link	1.74
728	Greater Accra	Ablekuma North	Odono Street	1.47

MINISTRY OF ROADS AND HIGHWAYS
REGIONAL BREAKDOWN OF COMPLETED ASPHALTIC OVERLAYS (2017 - 2022)

NO.	REGION	MUNICIPALITY	ROAD NAME	LENGTH (KM)
729	Greater Accra	Ablekuma North	Owusu Kofi Street	16.03
730	Greater Accra	Ablekuma North	Black Nile Street	5.66
731	Greater Accra	Ablekuma North	Naa Otabia Street	3.62
732	Greater Accra	Ablekuma North	Mallam Sulley Street	3.29
733	Greater Accra	Ablekuma North	Bubuashie Asere Ayitey Road	0.83
734	Greater Accra	Ablekuma North	Accra Academy School Main Road (North)	0.90
735	Greater Accra	Ablekuma North	Accra Academy Main Gate (South)	0.17
736	Greater Accra	Ablekuma North	Branch @ 840 Rhs (Dometary)	0.17
737	Greater Accra	Ablekuma North	Bongalo Street	0.16
738	Greater Accra	Ablekuma North	Nyami Ginor Avenue/Agbon Boi Road	1.87
739	Greater Accra	Ablekuma North	Nii Amasa Street	0.72
740	Greater Accra	Ablekuma North	Nikoi Alai Street	1.12
741	Greater Accra	Ablekuma North	Tabo Street	0.66
742	Greater Accra	Ablekuma North	Bawa Yakubu	0.77
743	Greater Accra	Ablekuma North	Akpatrumor Street/Abete	0.77

MINISTRY OF ROADS AND HIGHWAYS
REGIONAL BREAKDOWN OF COMPLETED ASPHALTIC OVERLAYS (2017 -2022)

NO.	REGION	MUNICIPALITY	ROAD NAME	LENGTH (KM)
744	Greater Accra	Ablekuma North	Nma Street	0.48
745	Greater Accra	Ablekuma North	Abeley Link	0.22
746	Greater Accra	Ablekuma North	Kakatsofu Street	0.26
747	Greater Accra	Ablekuma North	Frimpong Street	0.15
748	Greater Accra	Okaikoi North	Loop Street	0.41
749	Greater Accra	Okaikoi North	Ama Kofi Street	0.16
750	Greater Accra	Okaikoi North	Nii Kwajan Dodoo Street	0.32
751	Greater Accra	Okaikoi North	Pentecost Church Road	0.14
752	Greater Accra	Okaikoi North	Asafoiatse Adama Street	0.27
753	Greater Accra	Okaikoi North	Jen St Lapaz	0.41
754	Greater Accra	Okaikoi North	Arpegyio	0.33
755	Greater Accra	Okaikoi North	Manpon Okai Avenue	1.71
756	Greater Accra	Okaikoi North	Nii Okaiman Avenue	1.33
757	Greater Accra	Okaikoi North	Abetei Street	2.61
758	Greater Accra	Okaikoi North	Teiku Baah	0.78

MINISTRY OF ROADS AND HIGHWAYS
REGIONAL BREAKDOWN OF COMPLETED ASPHALTIC OVERLAYS (2017 - 2022)

NO.	REGION	MUNICIPALITY	ROAD NAME	LENGTH (KM)
759	Greater Accra	Okaikoi North	Ofori Tibo Avenue	0.47
760	Greater Accra	Okaikoi North	Police Hospital	1.46
761	Greater Accra	Okaikoi North	Prison	0.79
762	Greater Accra	Okaikoi North	Akwateman	0.45
763	Greater Accra	Okaikoi North	Nii Ayi Kushie Street	0.97
764	Greater Accra	Okaikoi North	Baptist Avenue	0.05
765	Greater Accra	Okaikoi North	Doris Obodai Avenue	1.22
766	Greater Accra	Ga North	Numo Addo Anna Avenue	0.58
767	Greater Accra	Ga North	Mile 7 Road (Nii Okaiman West)	1.00
768	Greater Accra	Ga North	Malakai Avenue	0.31
769	Greater Accra	Ga North	Raster Crescent	0.18
770	Greater Accra	Ga North	Emmaland Avenue	0.42
771	Greater Accra	Ga North	Plum Avenue	0.05
772	Greater Accra	Ga North	Navey Lane	0.06
773	Greater Accra	Ga North	Pear Lane	0.15

MINISTRY OF ROADS AND HIGHWAYS
REGIONAL BREAKDOWN OF COMPLETED ASPHALTIC OVERLAYS (2017 -2022)

NO.	REGION	MUNICIPALITY	ROAD NAME	LENGTH (KM)
774	Greater Accra	Ga North	1St Lane	0.08
775	Greater Accra	Ga North	Asiko Avenue	0.41
776	Greater Accra	Ga North	Champion Avenue	0.40
777	Greater Accra	Ga North	Akote Krobo Saki Avenue	0.57
778	Greater Accra	Ga North	Adu Lane	0.06
779	Greater Accra	Ga North	Aku Link	0.15
780	Greater Accra	Ga North	Mikabu Street	0.07
781	Greater Accra	Ga North	From William T Okai Avenue (King Tackie Tawiah Avenue	1.46
782	Greater Accra	Ga North	Justice Brobbey Avenue	0.52
783	Greater Accra	Ga North	Manye Adorkor Avenue	0.98
784	Greater Accra	Ga North	Red Okai Street	0.06
785	Greater Accra	Ga North	St Fisher Street	0.03
786	Greater Accra	Ga North	Prince Okai Street	0.02
787	Greater Accra	ADMA	Poukin Avenue	0.26
788	Greater Accra	ADMA	Sky Blue Street	0.14

MINISTRY OF ROADS AND HIGHWAYS			
REGIONAL BREAKDOWN OF COMPLETED ASPHALTIC OVERLAYS (2017 - 2022)			

NO.	REGION	MUNICIPALITY	ROAD NAME	LENGTH (KM)
789	Greater Accra	ADMA	2Nd Street	0.39
790	Greater Accra	ADMA	Kinshasha Avenue/Bathur Street	1.84
791	Greater Accra	ADMA	Bissau Avenue	0.75
792	Greater Accra	ADMA	Anum Yemo Creasent	0.29
793	Greater Accra	ADMA	Lagos Link	0.12
794	Greater Accra	ADMA	Abotsi Avenue	0.79
795	Greater Accra	ADMA	Tripoli Street	0.36
796	Greater Accra	ADMA	Kigali Aenue	0.38
797	Greater Accra	ADMA	Zaire Street	0.42
798	Greater Accra	ADMA	Lilongwe Avenue	0.23
799	Greater Accra	ADMA	Djani Ashie Street	0.79
800	Greater Accra	ADMA	Otele Avenue	1.10
801	Greater Accra	ADMA	Harare Street	0.38
802	Greater Accra	ADMA	Carl Remdoff Street	0.89
803	Greater Accra	ADMA	27Th Street (Wheat Street)	0.71

MINISTRY OF ROADS AND HIGHWAYS
REGIONAL BREAKDOWN OF COMPLETED ASPHALTIC OVERLAYS (2017 -2022)

NO.	REGION	MUNICIPALITY	ROAD NAME	LENGTH (KM)
804	Greater Accra	Ablekuma West	Sankofa Avenue	0.22
805	Greater Accra	Ablekuma West	Sorghum Street	0.14
806	Greater Accra	Ablekuma West	Church Street	0.48
807	Greater Accra	Ablekuma West	Gye Nyame Street	0.67
808	Greater Accra	Ablekuma West	Poultry Farm Road	0.88
809	Greater Accra	Ablekuma West	Aliu Mahama Street	1.87
810	Greater Accra	Ablekuma West	Akwei Onufu Gbortsui	0.89
811	Greater Accra	Ablekuma West	Attoh Street	0.34
812	Greater Accra	Ablekuma West	Kaaklo Street	0.14
813	Greater Accra	Ablekuma West	Ablongo Strret	0.46
814	Greater Accra	Ablekuma West	Atta Adoko Street	0.63
815	Greater Accra	Ablekuma West	Akpaki Street	0.32
816	Greater Accra	Ablekuma West	Dansoman Road	1.15
817	Greater Accra	LANMA	Asafoatse Yartey Street	0.20
818	Greater Accra	LANMA	Angelica Street	0.26

NO.	REGION	MUNICIPALITY	ROAD NAME	LENGTH (KM)
819	Greater Accra	LANMA	Naa Atsewi Street	0.31
820	Greater Accra	LANMA	Wowooti Road	2.52
821	Greater Accra	LANMA	Kpanlogo Road	0.59
822	Greater Accra	LANMA	Abonua Street	0.32
823	Greater Accra	LANMA	Adotey Mingle Street	0.28
824	Greater Accra	ADMA	Ameo Street	0.32
825	Greater Accra	ADMA	Obonu Road	0.79
826	Greater Accra	ADMA	Pamplo Street	0.66
827	Greater Accra	ADMA	Abla Marmom Street	1.26
828	Greater Accra	ADMA	Ali Jara Street	0.71
829	Greater Accra	ADMA	Glefe Road A	0.48
830	Greater Accra	ADMA	Glefe Station Road	1.48
831	Greater Accra	ADMA	Justice E.N.P. Sawah Street	0.56
832	Greater Accra	ADMA	Justice P Acher Avenue	0.53
833	Greater Accra	ADMA	Sowah Close	0.20

MINISTRY OF ROADS AND HIGHWAYS	
REGIONAL BREAKDOWN OF COMPLETED ASPHALTIC OVERLAYS (2017 - 2022)	

NO.	REGION	MUNICIPALITY	ROAD NAME	LENGTH (KM)
834	Greater Accra	ADMA	Justice Azu Crabbe Street	0.22
835	Greater Accra	ADMA	Justice F Apaloo Avenue	0.27
836	Greater Accra	ADMA	Air Vice Marshall Ahi Street	0.26
837	Greater Accra	ADMA	Justice Sarkodee Addo Avenue	0.29
838	Greater Accra	ADMA	Okine Avenue	0.52
839	Greater Accra	ADMA	Adei Crescent	0.51
840	Greater Accra	ADMA	Dei Street	0.18
841	Greater Accra	ADMA	Dei Close	0.19
842	Greater Accra	ADMA	Nii Ablade Kortey Avenue	0.58
843	Greater Accra	ADMA	Nii Amon Kotey Street	0.24
844	Greater Accra	ADMA	Garden Street	1.17
845	Greater Accra	ADMA	Jungle Avenue	1.05
846	Greater Accra	ADMA	Sunflower Street	0.70
847	Greater Accra	ADMA	Blackberry Avenue	0.22
848	Greater Accra	ADMA	Almond Avenue	0.29

	REGIONAL BREAKDOWN OF COMPLETED ASPHALTIC OVERLATS (2017 -2022)					
NO.	REGION	MUNICIPALITY		LENGTH (KM)		
849	Greater Accra	ADMA	Daffodi Avenue	0.53		
850	Greater Accra	ADMA	Mulberry Street	0.46		
851	Greater Accra	ADMA	Lentil Street	0.14		
852	Greater Accra	ADMA	Teak Avenue	0.26		
853	Greater Accra	ADMA	Lettuce Avenue	0.13		
854	Greater Accra	ADMA	Passion Street	0.22		
855	Greater Accra	ADMA	Raspberry Street	0.17		
856	Greater Accra	ADMA	Lavender Avenue	0.24		
857	Greater Accra	ADMA	Nii Kortey Amlin Avenue	0.68		
858	Greater Accra	ADMA	Adjah Abasa Street	0.24		
859	Greater Accra	ADMA	Branch At Ch : 93	0.16		
860	Greater Accra	ADMA	Kotey Joseph Street	0.50		
861	Greater Accra	ADMA	Dzanifio Street	0.71		
862	Greater Accra	ADMA	Hackman Street	0.74		
863	Greater Accra	ADMA	Mango Restaurant	0.35		

MINISTRY OF ROADS AND HIGHWAYS
REGIONAL BREAKDOWN OF COMPLETED ASPHALTIC OVERLAYS (2017 -2022)

NO.	REGION	MUNICIPALITY	ROAD NAME	LENGTH (KM)
864	Greater Accra	ADMA	Save The Natural Eye Clinic Road	0.85
865	Greater Accra	ADMA	Branch At Ch :820 Lhs	0.30
866	Greater Accra	ADMA	Mempeasem Methodiest Church Road	1.19
867	Greater Accra	ADMA	Link Nii Sar Road	0.24
868	Greater Accra	ADMA	Highbridge Guest Lodge Road	1.12
869	Greater Accra	ADMA	Ayele/Asaka - Mempeasam Road	0.74
870	Greater Accra	ADMA	Branch At Ch : 740 Rhs	0.16
871	Greater Accra	ADMA	Branch At Ch : 721	0.20
872	Greater Accra	ADMA	Trinity Junction Road	0.61
873	Greater Accra	ADMA	Branch At Trinity Junction Road (Lhs)	0.25
874	Greater Accra	ADMA	Kinshasha Avenue Road	0.32
875	Greater Accra	ADMA	Kinshasha Close	0.44
876	Greater Accra	ADMA	Branch At 430	0.17
877	Greater Accra	ADMA	Nii Sai Street	1.34
878	Greater Accra	ADMA	Adie Crescent	0.61

MINISTRY OF ROADS AND HIGHWAYS
REGIONAL BREAKDOWN OF COMPLETED ASPHALTIC OVERLAYS (2017 - 2022)

NO.	REGION	MUNICIPALITY	ROAD NAME	LENGTH (KM)
879	Greater Accra	ADMA	Lusaka Street	0.23
880	Greater Accra	ADMA	Cotounu Street	0.41
881	Greater Accra	ADMA	Jj Rawlings Link	0.24
882	Greater Accra	ADMA	Lagos Avenue Sectional Repairs	0.11
883	Greater Accra	ADMA	Swb4 Road	0.31
884	Greater Accra	ADMA	Dakar Street (Starting @ Ch 0+465)	0.17
885	Greater Accra	ADMA	Apple Avenue	0.16
886	Greater Accra	ADMA	Nii Osae Ntiful Avenue	1.37
887	Greater Accra	ADMA	Ntiful Avenue	0.35
888	Greater Accra	ADMA	Sunnuside Pharmacy Road	0.13
889	Greater Accra	ADMA	Banana Avenue	0.62
890	Greater Accra	ADMA	Aluguintugui Avenue	0.56
891	Greater Accra	ADMA	Cateface Street	0.18
892	Greater Accra	ADMA	Potato Avenue	0.30
893	Greater Accra	ADMA	Parsnip Street	0.40

MINISTRY OF ROADS AND HIGHWAYS
REGIONAL BREAKDOWN OF COMPLETED ASPHALTIC OVERLAYS (2017 - 2022)

NO.	REGION	MUNICIPALITY	ROAD NAME	LENGTH (KM)
894	Greater Accra	ADMA	Pineapple Street	0.26
895	Greater Accra	ADMA	Pawpaw Street	1.44
896	Greater Accra	ADMA	Nuu Kotey Baale Avenue	0.78
897	Greater Accra	ADMA	Nii Sai Road	0.85
898	Greater Accra	ADMA	Adjei Crescent	0.25
899	Greater Accra	ADMA	Klanaa Avenue	0.49
900	Greater Accra	ADMA	Vanilla St.	0.59
901	Greater Accra	ADMA	Abafum Avenue	0.49
902	Greater Accra	ADMA	Kwaku Boi St.	0.21
903	Greater Accra	ADMA	Adjei Anuno St.	0.17
904	Greater Accra	ADMA	Calvary Baptist Church	0.13
905	Greater Accra	ADMA	Anyetei Kwakwanya	0.40
906	Greater Accra	ADMA	1St Adma Drive	0.13
907	Greater Accra	ADMA	2Nd Adma Drive	0.12
908	Greater Accra	ADMA	E&E Medical Centre	0.22

MINISTRY OF ROADS AND HIGHWAYS
REGIONAL BREAKDOWN OF COMPLETED ASPHALTIC OVERLAYS (2017 - 2022)

NO.	REGION	MUNICIPALITY	ROAD NAME	LENGTH (KM)
909	Greater Accra	ADMA	Nmai St.	0.35
910	Greater Accra	ADMA	Block 21/22	0.14
911	Greater Accra	ADMA	Block 38	0.13
912	Greater Accra	ADMA	Court 16	0.20
913	Greater Accra	ADMA	Odoi Atesena Avenue	0.20
914	Greater Accra	ADMA	Upsa	2.99
915	Greater Accra	ADMA	Rawlings Circle - Upsa	0.37
916	Greater Accra	ADMA	Nii Amoah Ollenu Street	0.62
917	Greater Accra	ADMA	Dzorwolu Coleman Street	0.30
918	Greater Accra	ADMA	Nii Yeboah Street	0.24
919	Greater Accra	ТМА	Wolfe Close	0.17
920	Greater Accra	ТМА	Nii Ako Nortei Street	0.20
921	Greater Accra	ТМА	Sakumono Wulomo - Sanka Akaetey	0.83
922	Greater Accra	ТМА	Tema Manhean Main Road	0.95
923	Greater Accra	ТМА	Tema Manhean Primary 'B'School Road	0.59

NO.	REGION	MUNICIPALITY	ROAD NAME	LENGTH (KM)
924	Greater Accra	ТМА	Naval Base - Light House Road	0.31
925	Greater Accra	ТМА	Naval Base - Fire Service Road	1.38
926	Greater Accra	ТМА	Kofi Annan Avenue West	0.43
927	Greater Accra	ТМА	Avenue F West	0.82
928	Greater Accra	ТМА	4Th Street West	0.90
929	Greater Accra	ТМА	Aromo Crescent	0.36
930	Greater Accra	ТМА	2Nd Street East	0.12
931	Greater Accra	ТМА	Avenue E East	0.17
932	Greater Accra	ТМА	Kofi Annan Street	1.86
933	Greater Accra	ТМА	Aviation Road	0.75
934	Greater Accra	ТМА	Onyasia Street	0.28
935	Greater Accra	ТМА	Amber Close	0.25
936	Greater Accra	ТМА	Quarcoo Lane	0.35
937	Greater Accra	LADMA	Nortei Abubio Lp	0.32
938	Greater Accra	LADMA	Sir Arku Korsah	0.47

MINISTRY OF ROADS AND HIGHWAYS
REGIONAL BREAKDOWN OF COMPLETED ASPHALTIC OVERLAYS (2017 - 2022)

NO.	REGION	MUNICIPALITY	ROAD NAME	LENGTH (KM)
939	Greater Accra	LADMA	Kortei Abubio	0.44
940	Greater Accra	LADMA	Nii Noi Fetreke	1.60
941	Greater Accra	LADMA	Niime Lane	0.22
942	Greater Accra	LADMA	Osu Baclu	0.34
943	Greater Accra	LADMA	Trinity	0.84
944	Greater Accra	LADMA	Burma Camp	15.00
945	Greater Accra	Ayawaso West Wuogon	Ayawaso	2.34
946	Greater Accra	LADMA	Burma Camp	15.00
947	Greater Accra	Korley Klottey	Osu And Labone Area Roads	13.00
948	Greater Accra	LEKMA	Military Barracks Roads and Parade Grounds, Burma Camp	80.00
949	Greater Accra	Tema West	Tema West	5.00
950	Greater Accra	Ga South	Gbawe Area Roads	4.00
951	Greater Accra	Ga South	Ngleshie Amanfrom	5.00
952	Greater Accra	Okaikwei North	Tesano Roads	8.60
953	Greater Accra	Military	Burma Camp Roads	18.00

NO.	REGION	MUNICIPALITY	ROAD NAME	LENGTH (KM)
954	Greater Accra	Ayawaso West	Airport Residential Roads	5.00
955	Greater Accra	Weija Gbawe	Gbawe	13.00
956	Greater Accra	Tema West & Tema East	Tema Roads	26.00
957	Greater Accra	Security	Parliament House	1.90
958	Greater Accra	Security	Bni	1.00
959	Greater Accra	Security	National Security	1.60
960	Greater Accra	Tema	Tema Roads	3.50
961	Greater Accra	Adenta	Ntreh Avenue	0.49
962	Greater Accra	Adenta	Nii Adjei Kwabena Road	1.66
963	Greater Accra	Adenta	Ayabeng Street & Lame Dwaame Street (De- Youngsters)	0.36
964	Greater Accra	Adenta	Icgc Road	1.54
965	Greater Accra	Ayawaso	Mantaka Avenue Link	0.30
966	Greater Accra	Ayawaso	Shika Shika Street (Abelemkpe)	0.95
967	Greater Accra	Ayawaso	Lincln Road (Abelemkpe)	0.45
968	Greater Accra	Ayawaso	Archer Road (Abelemkpe)	0.66

MINISTRY OF ROADS AND HIGHWAYS	
REGIONAL BREAKDOWN OF COMPLETED ASPHALTIC OVERLAYS (2017 -2022)	

NO.	REGION	MUNICIPALITY	ROAD NAME	LENGTH (KM)
969	Greater Accra	Ayawaso	Dr.Kwarteng Road (Alajo)	0.90
970	Greater Accra	Ayawaso	Alajo High Street (Nima/Kotobabi)	0.67
971	Greater Accra	Ayawaso	Abavana Street	0.77
972	Greater Accra	Ayawaso	Hill Street (Nima New Town)	0.33
973	Greater Accra	Ayawaso	Baba Alhmadu Street	0.63
974	Greater Accra	Ayawaso	Maamobi 1St Link	0.86
975	Greater Accra	Ayawaso	Maaobi 3Rd Link	0.34
976	Greater Accra	Ayawaso	Maamobi 4Th Link	0.34
977	Greater Accra	Ayawaso	Hospital Drive	0.47
978	Greater Accra	Ayawaso	Mr. Ayebeng Street	0.47
979	Greater Accra	Ayawaso	Dr. Esther Boahene Street	0.28
980	Greater Accra	Tema West	Unity Street	2.50
981	Greater Accra	Ayawaso	Captain A.A Ocloo Street	0.41
982	Greater Accra	Ayawaso	Asaforanye Amarkai Street	0.47
983	Greater Accra	Ayawaso	Odaitso Street	0.50

MINISTRY OF ROADS AND HIGHWAYS
REGIONAL BREAKDOWN OF COMPLETED ASPHALTIC OVERLAYS (2017 - 2022)

NO.	REGION	MUNICIPALITY	ROAD NAME	LENGTH (KM)
984	Greater Accra	Ayawaso	Ajakroba Street	0.86
985	Greater Accra	Ayawaso	Chief Chamba Street	0.33
986	Greater Accra	Ayawaso	Odonkor Street	0.15
987	Greater Accra	Ayawaso	Obakrowa Close	0.55
988	Greater Accra	Ayawaso	Nii Sentse	0.17
989	Greater Accra	Ayawaso	S.C Nartey Street	0.17
990	Greater Accra	Ayawaso	Osu Ashante Street	0.72
991	Greater Accra	Ayawaso	Osakrikri Street	0.46
992	Greater Accra	Ayawaso	Bishop Bob Hawkson Close	0.29
993	Greater Accra	Ayawaso	Sorse Street	0.38
994	Greater Accra	Trobu	Asofan Main Road	2.03
995	Greater Accra	Ablekuma Central/West/South	Nii Aboase Street(Abossey Okai)	0.41
996	Greater Accra	Ablekuma Central/West/South	Kpakpo Mannkrolo Street(Mataheko)	1.33
997	Greater Accra	Ablekuma Central/West/South	Dr. Busia Street Odorkor	0.75
998	Greater Accra	Ablekuma Central/West/South	Aku Omenu Street/Mantse Kwao Street(Odorkor)	1.43

NO.	REGION	MUNICIPALITY	ROAD NAME	LENGTH (KM)
999	Greater Accra	Ablekuma Central/West/South	Korley Kojo/Garden Street(Odorkor)	1.07
1000	Greater Accra	Ablekuma Central/West/South	Outer Ring Road(Dansoman)	0.78
1001	Greater Accra	Ashiedu Keteke	Adedenkpo Road(Accra)	0.52
1002	Greater Accra	Ashiedu Keteke	Okomfo Sarpei(Accra)	0.78
1003	Greater Accra	Ashiedu Keteke	Agbon Kwatei(Accra)	0.79
1004	Greater Accra	Ashiedu Keteke	Fearon Road(Accra)	0.48
1005	Greater Accra	Ashiedu Keteke	Ocquay Road(Accra)	0.29
1006	Greater Accra	Ashiedu Keteke	Bank Road/Bishop Lamere(Accra)	0.27
1007	Greater Accra	Ashiedu Keteke	Nii Kwe Duodu Road(Accra)	0.78
1008	Greater Accra	Ashiedu Keteke	Amumomo Road	0.13
1009	Greater Accra	Ashiedu Keteke	Okaitey Nettey	0.36
1010	Greater Accra	Okaikoi	Tetteh Okuley Ave.(Abofu)	1.01
1011	Greater Accra	Okaikoi	Aaye - Ayefee Ave./Pumpkin Ave.(Aketeyman)	1.50
1012	Greater Accra	Okaikoi	Nii Adana Street(Akweteyman)	1.20
1013	Greater Accra	Okaikoi	Kwashie Bezrot Street	1.04

NO.	REGION	MUNICIPALITY	ROAD NAME	LENGTH (KM)
1014	Greater Accra	Okaikoi	Obuobi Gonnor Street(Fadama)	1.36
1015	Greater Accra	Okaikoi	Justice Brobbey Street(Achimota)	0.57
1016	Greater Accra	Okaikoi	Prince Okai Street/Manye Adorkor Avenue(Achimota)	0.44
1017	Greater Accra	Okaikoi	Red Okai Street(Achimota)	0.52
1018	Greater Accra	Okaikoi	Silver Link(Achimota)	0.25
1019	Greater Accra	Okaikoi	2Nd Street(Mile 7)	0.54
1020	Greater Accra	Okaikoi	10Th Street(Achimota)	0.73
1021	Greater Accra	Okaikoi	Race Course To Sowutuom(Race Course)	1.52
1022	Greater Accra	Abeka	Church Road/Botwe Avenue (Abeka)	1.10
1023	Greater Accra	Okaikoi	Fadama Road (Fadama)	0.48
1024	Greater Accra	Okaikoi	Ayawaso Road(Fadama)	0.99
1025	Greater Accra	Okaikoi	Korlegon Street(Fadama)	1.21
1026	Greater Accra	Okaikoi	Obonu Street/Nii Danko Street(North Kaneshie)	1.48
1027	Greater Accra	Okaikoi	Trakor Street/Obuabi Gonno Street(Fadama)	1.34
1028	Greater Accra	Okaikoi	Silicon And 6Th Road	1.06

MINISTRY OF ROADS AND HIGHWAYS
REGIONAL BREAKDOWN OF COMPLETED ASPHALTIC OVERLAYS (2017 -2022)

NO.	REGION	MUNICIPALITY	ROAD NAME	LENGTH (KM)
1029	Greater Accra	Ablekuma North	Oshipi Street(North Kaneshie)	1.32
1030	Greater Accra	Ablekuma North	Boame Street(North Kaneshie)	1.18
1031	Greater Accra	Ablekuma North	Nii Adaman/Kristo Asafo Street(Darkuman)	1.99
1032	Greater Accra	La Dadekotopon	Switchback Road(Cantoments)	0.50
1033	Greater Accra	La Dadekotopon	Peter Ala Adjetey Road	1.27
1034	Greater Accra	La Dadekotopon	2Nd Circular Road(Cantoments)	1.23
1035	Greater Accra	Tema West	Selected Roads In Tema Comm.10,11	5.00
1036	Greater Accra	Tema West	Link To Klagon(Comm.16)(Mango Street)	1.30
1037	Greater Accra	Tema West	Comm.3 Site A And B Area Roads	5.00
1038	Greater Accra	Tema West	Sakumono Ghacem Flats	2.07
1039	Greater Accra	Tema West	Queensland International School Jhs	0.61
1040	Greater Accra	Tema West	Ssnit Area Roads, Comm.5	2.28
1041	Greater Accra	Tema West	A-Lng, Comm.2(Adom Fm Area)	1.99
1042	Greater Accra	Tema West	J-Country(Mangoase Area)	1.50
1043	Greater Accra	Tema West	Pv Obeng/Halcrow Road, Comm.2	0.73

MINISTRY OF ROADS AND HIGHWAYS
REGIONAL BREAKDOWN OF COMPLETED ASPHALTIC OVERLAYS (2017 -2022)

NO.	REGION	MUNICIPALITY	ROAD NAME	LENGTH (KM)
1044	Greater Accra	Tema West	Community 18,19 & 20 Area Roads	6.10
1045	Greater Accra	Tema West	Amattoe Link 1	0.17
1046	Greater Accra	Tema West	Amattoe Link 3	0.19
1047	Greater Accra	Tema West	Third Avenue Link 1	0.29
1048	Greater Accra	Tema West	Third Avenue Link 2	0.11
1049	Greater Accra	Tema West	Third Avenue Link 3	0.14
1050	Greater Accra	Tema West	Third Avenue Link 4	0.11
1051	Greater Accra	Tema West	Third Avenue Link 5	0.11
1052	Greater Accra	Tema West	Zone 2 Area Roads-Community 5	1.13
1053	Greater Accra	Tema West	Milletia Street	0.36
1054	Greater Accra	Tema West	Mango Street	0.21
1055	Greater Accra	Tema West	Cassia Link	0.07
1056	Greater Accra	Tema West	Mahogany Street	0.22
1057	Greater Accra	Tema West	Eucalyptus Close	0.43
1058	Greater Accra	Tema West	Pine Street	0.18

MINISTRY OF ROADS AND HIGHWAYS
REGIONAL BREAKDOWN OF COMPLETED ASPHALTIC OVERLAYS (2017 - 2022)

NO.	REGION	MUNICIPALITY	ROAD NAME	LENGTH (KM)
1059	Greater Accra	Tema West	Kwakwa Street	0.18
1060	Greater Accra	Tema West	Onyina Street	0.27
1061	Greater Accra	Tema West	Afromosia Close	0.23
1062	Greater Accra	Tema West	Odum Close	0.23
1063	Greater Accra	Tema West	Almond Close	0.20
1064	Greater Accra	Tema West	Plantain Street	0.32
1065	Greater Accra	Tema West	Cassava Street	0.17
1066	Greater Accra	Tema West	Banana Street	0.17
1067	Greater Accra	Tema West	Pawpaw Street	0.11
1068	Greater Accra	Tema West	Casuarina Close	0.10
1069	Greater Accra	Tema West	Voilet Network Roads Section 1	0.20
1070	Greater Accra	Tema West	Voilet Network Roads Section 2	0.23
1071	Greater Accra	Tema West	Lemon Close	0.25
1072	Greater Accra	Tema West	Lime Close	0.25
1073	Greater Accra	Tema West	Orange Close	0.25

MINISTRY OF ROADS AND HIGHWAYS
REGIONAL BREAKDOWN OF COMPLETED ASPHALTIC OVERLAYS (2017 - 2022)

NO.	REGION	MUNICIPALITY	ROAD NAME	LENGTH (KM)
1074	Greater Accra	Tema West	Grapefruit Street	0.25
1075	Greater Accra	Tema West	Clementine	0.25
1076	Greater Accra	Tema West	Neem Street	0.25
1077	Greater Accra	Tema West	Avacado Street	0.25
1078	Greater Accra	Tema West	Acacia Street	0.25
1079	Greater Accra	Tema West	Coconut Link 1	0.25
1080	Greater Accra	Tema West	Zebra Link	0.21
1081	Greater Accra	Tema West	Yak Close	0.21
1082	Greater Accra	Tema West	Wapiti Close	0.21
1083	Greater Accra	Tema West	Turtle Close	0.21
1084	Greater Accra	Tema West	Salamander	0.21
1085	Greater Accra	Tema West	Unicorn Lane	0.21
1086	Greater Accra	Tema West	Vixen Close	0.21
1087	Greater Accra	Tema West	Citrus Avenue	0.25
1088	Greater Accra	Tema West	Bamboo Close	0.25

MINISTRY OF ROADS AND HIGHWAYS
REGIONAL BREAKDOWN OF COMPLETED ASPHALTIC OVERLAYS (2017 -2022)

NO.	REGION	MUNICIPALITY	ROAD NAME	LENGTH (KM)
1089	Greater Accra	Tema West	Bamboo Link	0.25
1090	Greater Accra	Tema West	Rose Close	0.25
1091	Greater Accra	Tema West	Croton Close	0.25
1092	Greater Accra	Tema West	Almond Close	0.32
1093	Greater Accra	Tema West	Voilet Network Road Section 3	0.29
1094	Greater Accra	Gbawe	Bulemin Road	1.70
1095	Greater Accra	Gbawe	Oblogo To Gbawe Place	2.63
1096	Greater Accra	Gbawe	Tetegu Main Road	1.16
1097	Greater Accra	Gbawe	New Aplaku Main Road	1.32
1098	Greater Accra	Gbawe	Amanfrom Main Road	3.66
1099	Greater Accra	Gbawe	Cp Main Road	1.61
1100	Greater Accra	Gbawe	New Bortianor Road	1.58
1101	Greater Accra	Korle Klottey	Eseefoo Close 1	0.14
1102	Greater Accra	Korle Klottey	Eseefoo Close 2	0.72
1103	Greater Accra	Korle Klottey	Offin Lane 1	0.07

MINISTRY OF ROADS AND HIGHWAYS				
REGIONAL BREAKDOWN OF COMPLETED ASPHALTIC OVERLAYS (2017 -2022)				
REGION	MUNICIPALITY	ROAD NAME	LENG	

NO.	REGION	MUNICIPALITY	ROAD NAME	LENGTH (KM)
1104	Greater Accra	Korle Klottey	Offin Lane 2	0.19
1105	Greater Accra	Korle Klottey	Yeeyieye Loop 1	0.07
1106	Greater Accra	Korle Klottey	Yeeyieye Loop 2	0.20
1107	Greater Accra	Korle Klottey	Afram Road 1	0.41
1108	Greater Accra	Korle Klottey	Afram Road 2	0.20
1109	Greater Accra	Korle Klottey	Ajenuloo Lane	0.29
1110	Greater Accra	Korle Klottey	Odanta Road	0.41
1111	Greater Accra	Korle Klottey	Okukuseku Street 1	0.14
1112	Greater Accra	Korle Klottey	Okukuseku Street 2	0.30
1113	Greater Accra	Korle Klottey	Akooshi Lane 1	0.25
1114	Greater Accra	Korle Klottey	Akooshi Lane 2	0.13
1115	Greater Accra	Korle Klottey	Swamp Groove Road 1	0.19
1116	Greater Accra	Korle Klottey	Swamp Groove Road 2	0.14
1117	Greater Accra	Korle Klottey	Nyadi Crescent 1	0.24
1118	Greater Accra	Korle Klottey	Nyadi Crescent 2	0.24

MINISTRY OF ROADS AND HIGHWAYS	
REGIONAL BREAKDOWN OF COMPLETED ASPHALTIC OVERLAYS (2017 -2022)	

NO.	REGION	MUNICIPALITY	ROAD NAME	LENGTH (KM)
1119	Greater Accra	Korle Klottey	Kaanyemi Crescent 1	0.16
1120	Greater Accra	Korle Klottey	Kaanyemi Crescent 2	0.14
1121	Greater Accra	Korle Klottey	Kaanyemi Crescent 3	0.18
1122	Greater Accra	Korle Klottey	Kaanyemi Crescent 4	0.16
1123	Greater Accra	Korle Klottey	Kaanyemi Crescent 5	0.13
1124	Greater Accra	Korle Klottey	Obenesu Lane	0.09
1125	Greater Accra	Korle Klottey	Anyemi Kpakpa Road	0.23
1126	Greater Accra	Korle Klottey	Borsue Lane	0.19
1127	Greater Accra	Korle Klottey	Nyanyo Link	0.42
1128	Greater Accra	Korle Klottey	Paradise Road 1	0.33
1129	Greater Accra	Korle Klottey	Paradise Road 2	0.23
1130	Greater Accra	Korle Klottey	Birim Loop 1	0.18
1131	Greater Accra	Korle Klottey	Birim Loop 2	0.01
1132	Greater Accra	Ga East / Ga West	Kwabenya Acp Road	1.89
1133	Greater Accra	Ga West	Nii Kpakpo Oblimpong Street	0.60

NO.	REGION	MUNICIPALITY	ROAD NAME	LENGTH (KM)
1134	Greater Accra	Ga West	Nii Ayi Lamptey I Crescent	0.79
1135	Greater Accra	Ga West	Amasaman Hospital Road	0.89
1136	Greater Accra	Ga West	Naa Dedefio Avenue	0.17
1137	Greater Accra	Ga West	Regional Office Entrance Road	0.04
1138	Greater Accra	Ga West	Regional Office Compound	0.02
1139	Greater Accra	Korle Klottey	Ahmado Ahidjo Road	0.29
1140	Greater Accra	Korle Klottey	Branch @ 160 On Ahmadi Ahidjo Road	0.26
1141	Greater Accra	Korle Klottey	Tabon Loop	0.26
1142	Greater Accra	Korle Klottey	Maurice Yameogo Road	0.15
1143	Greater Accra	Korle Klottey	Dr Isert Link	0.14
1144	Greater Accra	Korle Klottey	Sam Nujoma Road	0.22
1145	Greater Accra	Korle Klottey	Johnson Sirleaf Road	0.12
1146	Greater Accra	Korle Klottey	Govan Mbeki Road	0.31
1147	Greater Accra	Korle Klottey	Kenneth Kaunda Road 1	0.36
1148	Greater Accra	Korle Klottey	Kenneth Kaunda Road 2	0.11

MINISTRY OF ROADS AND HIGHWAYS
REGIONAL BREAKDOWN OF COMPLETED ASPHALTIC OVERLAYS (2017 -2022)

NO.	REGION	MUNICIPALITY	ROAD NAME	LENGTH (KM)
1149	Greater Accra	Korle Klottey	Tafawa Balewa Link	0.13
1150	Greater Accra	Korle Klottey	Accra High School Entrance	0.23
1151	Greater Accra	Korle Klottey	Accra High School Assembly Grounds	0.50
1152	Greater Accra	Korle Klottey	Sekou Toure Street	1.27
1153	Greater Accra	Korle Klottey	Examination Drive / Dr. Isert Street	1.80
1154	Greater Accra	Korle Klottey	Tafawa Balewa Avenue	1.20
1155	Greater Accra	Korle Klottey	Osofo Ayitey Okai Street	0.23
1156	Greater Accra	Korle Klottey	Kanfla Close	0.52
1157	Greater Accra	Korle Klottey	At The Golf Course	0.40
1158	Greater Accra	Tema West	Spintex Road	0.67
1159	Greater Accra	Korle Klottey	Sekou Toure Link	0.22
1160	Greater Accra	Ablekuma Central	Dr. Busia Street (Odorkor)	0.74
1161	Greater Accra	Okaikoi	Tetteh Okuley Avenue (Abofu)	0.31
1162	Greater Accra	Ablekuma North	Oshipi Street & Additional Roads	0.78
1163	Greater Accra	Tema West	Tema Communities 10, 11 & 12	2.58

MINISTRY OF ROADS AND HIGHWAYS
REGIONAL BREAKDOWN OF COMPLETED ASPHALTIC OVERLAYS (2017 - 2022)

NO.	REGION	MUNICIPALITY	ROAD NAME	LENGTH (KM)
1164	Greater Accra	Osu Klottey	Awusai Atso Street	0.66
1165	Greater Accra	Osu Klottey	Nii Kinka Dowuona	0.22
1166	Greater Accra	Osu Klottey	Osu Ashanti Blohum	0.27
1167	Greater Accra	Osu Klottey	Rev. Ritcher Hesse Street	0.28
1168	Greater Accra	Osu Klottey	Owula Kpakpa Street	0.28
1169	Greater Accra	Osu Klottey	Kings Street	0.11
1170	Greater Accra	Osu Klottey	Amantra Street	0.30
1171	Greater Accra	Osu Klottey	Basel Street	0.52
1172	Greater Accra	Osu Klottey	Abebrese Street	0.24
1173	Greater Accra	Osu Klottey	Ajumako Street	0.61
1174	Greater Accra	Osu Klottey	Joe Sonne Street	0.30
1175	Greater Accra	Osu Klottey	Wentum Street	0.27
1176	Greater Accra	Osu Klottey	Flamingo Drive	0.33
1177	Greater Accra	Osu Klottey	Ostrich Lane	0.19
1178	Greater Accra	Osu Klottey	Ghana National Fire Service Training School	1.48

MINISTRY OF ROADS AND HIGHWAYS	
REGIONAL BREAKDOWN OF COMPLETED ASPHALTIC OVERLAYS (2017 - 2022)	

NO.	REGION	MUNICIPALITY	ROAD NAME	LENGTH (KM)
1179	Greater Accra	Adentan	Nmai Dzorn Papafio Hills Road	2.50
1180	Greater Accra	Adentan	Nii Adjei Kumbla Avenue	0.80
1181	Greater Accra	Adentan	Odoi Beye Den Street	0.25
1182	Greater Accra	Adentan	Nii Adjei Okpong li Street	0.28
1183	Greater Accra	La Dade kotopon	Tse-Addo Area Roads	5.40
1184	Greater Accra	La Nkwantanang	North Legon Road (Lybia Quarter - Agbogba Road)	1.60
1185	Greater Accra	Ga East	Ashong Estates Roads	1.30
1186	Greater Accra	Ga East	Kwabenya Main Road	2.00
1187	Greater Accra	Ga West	Nii Amasa Oseiku li Avenue	1.10
1188	Greater Accra	La Dade kotopon	Tse Addo (Zenith College Road)	1.51
1189	Greater Accra	Adentan	Brig Gen R. Agboosu Avennue	0.68
1190	Greater Accra	Adentan	Nii Torgbor Crescent	0.92
1191	Greater Accra	Adentan	Boundary Road	0.01
1192	Greater Accra	Adentan	Emmanuel Villa Roundabout	0.08
1193	Greater Accra	Adentan	Lanmma Street	0.06

MINISTRY OF ROADS AND HIGHWAYS
REGIONAL BREAKDOWN OF COMPLETED ASPHALTIC OVERLAYS (2017 - 2022)

NO.	REGION	MUNICIPALITY	ROAD NAME	LENGTH (KM)
1194	Greater Accra	Adentan	Nii Ololi Street	0.38
1195	Greater Accra	Adentan	Dzormin Avenue	0.24
1196	Greater Accra	Tema East	Cocoa Processing Road	1.00
1197	Greater Accra	Krowor	Beach Drive	1.90
1198	Greater Accra	Okaikwei Central	Lomoko Link	0.09
1199	Greater Accra	Okaikwei Central	Osonor Street	0.28
1200	Greater Accra	Okaikwei Central	Lomoko Avenue	0.94
1201	Greater Accra	Okaikwei Central	Anoi Lantey	0.51
1202	Greater Accra	Okaikwei Central	Ahene Nukea Street	0.34
1203	Greater Accra	Okaikwei Central	Brenya Avenue	1.88
1204	Greater Accra	Okaikwei Central	Nii Allotey Street	0.65
1205	Greater Accra	Okaikwei Central	Saxel Street	0.73
1206	Greater Accra	Okaikwei Central	Silica Street	0.69
1207	Greater Accra	Okaikwei Central	Fantail Street	0.13
1208	Greater Accra	Okaikwei Central	Chalk Cresent	0.52

MINISTRY OF ROADS AND HIGHWAYS
REGIONAL BREAKDOWN OF COMPLETED ASPHALTIC OVERLAYS (2017 - 2022)

NO.	REGION	MUNICIPALITY	ROAD NAME	LENGTH (KM)
1209	Greater Accra	Okaikwei Central	Sunbird Street	0.41
1210	Greater Accra	Okaikwei Central	Cliff Street	0.64
1211	Greater Accra	Okaikwei Central	Flint Street	0.82
1212	Greater Accra	Okaikwei Central	Terma Street	0.23
1213	Greater Accra	Okaikwei Central	Travel Street	0.34
1214	Greater Accra	Okaikwei Central	Botwe Street	0.28
1215	Greater Accra	Okaikwei Central	New Fadama Street	1.57
1216	Greater Accra	Okaikwei Central	Shiek Usman Sharubutu Avenue	0.30
1217	Greater Accra	Okaikwei Central	Osuown Street	1.42
1218	Greater Accra	Okaikwei Central	Osuown Link	0.08
1219	Greater Accra	Okaikwei Central	Trako Street	1.27
1220	Greater Accra	Okaikwei Central	Bobo Link	0.12
1221	Greater Accra	Okaikwei Central	Brenya Link	0.44
1222	Greater Accra	Okaikwei Central	Lomoko Link 2	0.16
1223	Greater Accra	Okaikwei Central	Basalt Street	0.35

MINISTRY OF ROADS AND HIGHWAYS
REGIONAL BREAKDOWN OF COMPLETED ASPHALTIC OVERLAYS (2017 -2022)

NO.	REGION	MUNICIPALITY	ROAD NAME	LENGTH (KM)
1224	Greater Accra	Okaikwei Central	Calcite Street	0.20
1225	Greater Accra	Okaikwei Central	Ayawaso Street	1.27
1226	Greater Accra	Okaikwei North	Tetteh Okuley Street	0.74
1227	Greater Accra	Okaikwei North	Ofori Tibo Street	0.39
1228	Greater Accra	Okaikwei North	Aye Aaye F33 Street	0.79
1229	Greater Accra	Okaikwei North	Nii Adams Street	1.19
1230	Greater Accra	Okaikwei North	Pumpkin Avenue	1.01
1231	Greater Accra	Okaikwei North	Nii Okai Kwaku Street	0.69
1232	Greater Accra	Okaikwei North	Asafoaste Street	0.35
1233	Greater Accra	Okaikwei North	Tetteh Okuley Street	0.84
1234	Greater Accra	Okaikwei North	Arpeggio Street	0.34
1235	Greater Accra	Tema West	Tema Community 12 Area Roads - Banana Lane Street	0.22
1236	Greater Accra	Tema West	Tema Community 12 Area Roads - Orange Lane Street	0.16
1237	Greater Accra	Tema West	Community 11 Area Roads - 2Nd Lane Street	0.24
1238	Greater Accra	Tema West	Community 11 Area Roads - Dove Lane Street	0.22

MINISTRY OF ROADS AND HIGHWAYS	
REGIONAL BREAKDOWN OF COMPLETED ASPHALTIC OVERLAYS (2017 - 2022)	

NO.	REGION	MUNICIPALITY	ROAD NAME	LENGTH (KM)
1239	Greater Accra	Tema West	Community 11 Area Roads - 4Th Lane Street	0.25
1240	Greater Accra	Tema West	Tema Community 11 Area Roads - A Link Street	0.11
1241	Greater Accra	Tema West	Tema Community 11 Area Roads - B Link Street	0.21
1242	Greater Accra	Tema West	Tema Community 11 Area Roads - C Link Street	0.07
1243	Greater Accra	Tema West	Tema Community 11 Area Roads - D Link Street	0.10
1244	Greater Accra	Tema West	Tema Community 11 Area Roads - E Link Street	0.06
1245	Greater Accra	Tema West	Tema Community 11 Area Roads - Falcon Street Close	0.14
1246	Greater Accra	Tema West	Tema Community 11 Area Roads - Swallow Street Close	0.10
1247	Greater Accra	Tema West	Tema Community 11 Area Roads - 1St Lane Section 1 Street	0.31
1248	Greater Accra	Tema West	Tema Community 11 Area Roads - 1St Lane Section 2 Street	0.41
1249	Greater Accra	Tema West	Tema Community 11 Area Roads - 5Th Lane Street	0.31
1250	Greater Accra	Tema West	Community 11 Area Roads - 3Rd Lane Street	0.29
1251	Greater Accra	Tema West	Community 11 Area Roads - 6Th Lane Street	0.29
1252	Greater Accra	Tema West	Community 11 Area Roads - 6Th Lane Extension Street	0.05
1253	Greater Accra	Tema West	Community 10 Area Roads - First Close Street	0.25

NO.	REGION	MUNICIPALITY	ROAD NAME	LENGTH (KM)
1254	Greater Accra	Tema West	Community 10 Area Roads - Second Close Street	0.18
1255	Greater Accra	Tema West	Community 10 Area Roads - 5Th Avenue Street	0.75
1256	Greater Accra	Tema West	Community 10 Area Roads - 5Th Street Extension	0.04
1257	Greater Accra	Tema West	Tema Community 11 Area Roads - 7Th Lane Section 1 Street	0.14
1258	Greater Accra	Tema West	Community 11 Area Roads - 7Th Lane Section 2 Street	0.21
1259	Greater Accra	Tema West	Community 11 Area Roads - Lemon Avenue Street	0.98
1260	Greater Accra	Tema West	Community 11 Area Roads - Jumia Link Section 1 Street	0.08
1261	Greater Accra	Tema West	Community 11 Area Roads - Jumia Link Section 2 Street	0.08
1262	Greater Accra	Accra Metro	Adedenkpo Road	0.49
1263	Greater Accra	Accra Metro	Agbon Kwatei Road	0.68
1264	Greater Accra	Accra Metro	Okomfo Sarpei Road	0.54
1265	Greater Accra	Accra Metro	Mantse Kwao	1.49
1266	Greater Accra	Accra Metro	Bank Lane / Bishop Lamere	0.28
1267	Greater Accra	Accra Metro	Feoron Road	0.41
1268	Greater Accra	Accra Metro	Ocquaye Road	0.29

MINISTRY OF ROADS AND HIGHWAYS
REGIONAL BREAKDOWN OF COMPLETED ASPHALTIC OVERLAYS (2017 -2022)

NO.	REGION	MUNICIPALITY	MUNICIPALITY ROAD NAME	
1269	Greater Accra	Accra Metro	Old Cemetary Road	0.39
1270	Greater Accra	Korley Klottey	Ahmado Ahidjo Road	0.29
1271	Greater Accra	Korley Klottey	John Kasavubu Road	0.26
1272	Greater Accra	Korley Klottey	Tabon Loop	0.26
1273	Greater Accra	Korley Klottey	Maurice Yameogo Road	0.15
1274	Greater Accra	Korley Klottey	Dr Isert Link	0.14
1275	Greater Accra	Korley Klottey	Sam Nujoma Road	0.22
1276	Greater Accra	Korley Klottey	Johnson Sirleaf Road	0.12
1277	Greater Accra	Korley Klottey	Govan Mbeki Road	0.31
1278	Greater Accra	Korley Klottey	Kenneth Kauda Road 1	0.36
1279	Greater Accra	Korley Klottey	Kenneth Kauda Road 2	0.11
1280	Greater Accra	Korley Klottey	Tafawa Balewa Link	0.13
1281	Greater Accra	Korley Klottey	Accra High School Entrance	0.23
1282	Greater Accra	Korley Klottey	Sekou Toure Street	1.27
1283	Greater Accra	Korley Klottey	Examination Drive / Dr Isert Street	1.80

MINISTRY OF ROADS AND HIGHWAYS				
REGIONAL BREAKDOWN OF COMPLETED ASPHALTIC OVERLAYS (2017 - 2022)				

NO.	REGION	MUNICIPALITY	ROAD NAME	LENGTH (KM)
1284	Greater Accra	Korley Klottey	Tafawa Balewa Avenue	1.20
1285	Greater Accra	Korley Klottey	Osofo Ayitey Okai Street	0.23
1286	Greater Accra	Korley Klottey	Kanfla Close	0.52
1287	Greater Accra	Korley Klottey	Sekou Toure Link	0.39
1288	Greater Accra	Korley Klottey	Hockey Pitch	0.35
1289	Greater Accra	ABLEKUMA WEST	Western Link/Botoi Shienyo	3.23
1290	Greater Accra	ABLEKUMA WEST	Fontomfrom	0.07
1291	Greater Accra	ABLEKUMA WEST	3Rd Street/Calrendolf	0.39
1292	Greater Accra	ABLEKUMA WEST	Atannme Close	0.02
1293	Greater Accra	ABLEKUMA WEST	Faith Outreach Int. Ministry Lane	0.02
1294	Greater Accra	ABLEKUMA WEST	Moete Mpata Lane	0.03
1295	Greater Accra	ABLEKUMA WEST	Gome Street 1	0.02
1296	Greater Accra	ABLEKUMA WEST	Adotsoo Aflasu	0.02
1297	Greater Accra	ABLEKUMA WEST	Nii Sheh Link	0.10
1298	Greater Accra	ABLEKUMA WEST	Plubago Street (Rhs)	0.09

MINISTRY OF ROADS AND HIGHWAYS
REGIONAL BREAKDOWN OF COMPLETED ASPHALTIC OVERLAYS (2017 -2022)

NO.	REGION	MUNICIPALITY	ROAD NAME	LENGTH (KM)
1299	Greater Accra	ABLEKUMA WEST	Nii Akwei Notse Street	0.09
1300	Greater Accra	ABLEKUMA WEST	Adjetey Koblah Lane	0.11
1301	Greater Accra	ABLEKUMA WEST	Carica Papaya Close	0.13
1302	Greater Accra	ABLEKUMA WEST	Cycas Street (Rhs)	0.14
1303	Greater Accra	ABLEKUMA WEST	Cycas Street (Lhs)	0.29
1304	Greater Accra	ABLEKUMA WEST	Cordyline Street	0.31
1305	Greater Accra	ABLEKUMA WEST	Samachesia Street	0.36
1306	Greater Accra	ABLEKUMA WEST	Plubago Street (Lhs)	0.49
1307	Greater Accra	ABLEKUMA WEST	Abose Azata Loop	0.16
1308	Greater Accra	ABLEKUMA WEST	Pine Street	0.40
1309	Greater Accra	ABLEKUMA WEST	Naa Awula Quaye Road	0.69
1310	Greater Accra	ABLEKUMA WEST	Safed Street	0.23
1311	Greater Accra	ABLEKUMA WEST	Samenea Link	0.18
1312	Greater Accra	ABLEKUMA WEST	Nedlar Street	0.02
1313	Greater Accra	ABLEKUMA WEST	Gome Street 2	0.02


NO.	REGION	MUNICIPALITY	ROAD NAME	LENGTH (KM)
1314	Greater Accra	ABLEKUMA WEST	Nii Mantse Abose Street	0.02
1315	Greater Accra	ABLEKUMA WEST	Kokobri Street	0.25
1316	Greater Accra	ABLEKUMA WEST	Abraham Lamptey Street	0.03
1317	Greater Accra	ABLEKUMA WEST	Naa Okomfo Aku Street	0.00
1318	Greater Accra	ABLEKUMA WEST	Tingatin Street	0.02
1319	Greater Accra	LA NKWANTANANG MADINA	Kofi Annan Avenue Extension To Madina Culvert	0.38
1320	Greater Accra	LA NKWANTANANG MADINA	Avenue D East	0.22
1321	Greater Accra	LA NKWANTANANG MADINA	Fourth Avenue	0.06
1322	Greater Accra	LA NKWANTANANG MADINA	Modibo Keita Close	0.08
1323	Greater Accra	LA NKWANTANANG MADINA	Jomo Kenyata Close	0.30
1324	Greater Accra	LA NKWANTANANG MADINA	Ec Compound	0.03
1325	Greater Accra	LA NKWANTANANG MADINA	Osae Adjorkor Avenue	0.14
1326	Greater Accra	LA NKWANTANANG MADINA	Taatso Street	0.19
1327	Greater Accra	LA NKWANTANANG MADINA	Ntiful Avenue	0.20
1328	Greater Accra	LA NKWANTANANG MADINA	Osae Adjele Street	0.18

NO.	REGION	MUNICIPALITY	ROAD NAME	LENGTH (KM)
1329	Greater Accra	OKAIKOI NORTH	First Rangoon Street	0.28
1330	Greater Accra	OKAIKOI NORTH	Nca	0.12
1331	Greater Accra	OKAIKOI NORTH	Second Rangoon Close	0.21
1332	Greater Accra	OKAIKOI NORTH	Third Rangoon Close	0.20
1333	Greater Accra	OKAIKOI NORTH	Global Motors And Trading Link	0.06
1334	Greater Accra	OKAIKOI NORTH	Kweku Baako Road	0.26
1335	Greater Accra	OKAIKOI NORTH	Africa Lega Road	0.33
1336	Greater Accra	OKAIKOI NORTH	Franklyn Medical Centre Link Road	0.07
1337	Greater Accra	TEMA WEST	Mango Street	1.28
1338	Greater Accra	TEMA WEST	5Th Chapel Square	0.48
1339	Greater Accra	GA NORTH	Acp Link 1	0.74
1340	Greater Accra	GA NORTH	Acp Link 2	0.20
1341	Greater Accra	GA NORTH	Acp Link 3	0.80
	Greater Accra Total			971.08

NORTH FAST REGION



ASPHALTIC OVERLAY IN NALERIGU





MINISTRY OF ROADS & HIGHWAYS

DETAILS OF COMPLETED PROJECTS BY REGIONS (JANUARY 2017 - DECEMBER 2022)

REGION/ACTIVITY	LENGTH (KM)
North East	444.64
Asphalt Overlay	31.54
Construction	52.00
Gravelling/Regravelling	328.50
Rehabilitation	32.60

#	REGION	AGENCY	ACTIVITY	PROJECT DESCRIPTION	LENGTH (KM)	STATUS
252	North East	DFR	Rehabilitation	Spot Improvement Of Kubori - Yiranga	1.70	Completed
253	North East	DFR	Rehabilitation	Rehabilitation Of Kunkwa - Zanlow	4.50	Completed
254	North East	DFR	Rehabilitation	Spot Improvement Of Tiya Junction -Tiya - Tekura - Soba - Daboboya Junction Ph I	5.00	Completed
255	North East	DFR	Rehabilitation	Rehabilitation Of Tantala - Zukpeni Feeder Road Ph I (Gravelling)	10.40	Completed
256	North East	DFR	Rehabilitation	Rehabilitation Of Yagaba - Gbima Feeder Road Ph I (Km 0-5.0)-Gravelling	11.00	Completed
257	North East	DUR	Asphalt Overlay	Asphaltic Overlay of Selected Roads In the North East Region	31.54	Completed
258	North East	DFR	Gravelling/Regravelling	Upgading Of Kubori - Goriba (Gravelling)	30.50	Completed
259	North East	GHA	Construction	Wa - Walewale	52.00	Completed
260	North East	Various	Gravelling/Regravelling	Various	298.00	Completed
	North East Total				444.64	


MINISTRY OF ROADS AND HIGHWAYS
REGIONAL BREAKDOWN OF COMPLETED ASPHALTIC OVERLAYS (2017 -2022)

NO.	REGION	MUNICIPALITY	ROAD NAME	LENGTH (KM)
1342	North East	Walewale	Walewale Secondary School(Hospital)	3.15
1343	North East	Walewale	Market Road	2.13
1344	North East	Walewale	Walewale - Gambaga Road and Links	5.65
1345	North East	Nalerigu	Outreach Road	1.56
1346	North East	Nalerigu	Ntc Road	0.69
1347	North East	Nalerigu	Outreach Annex Road	0.29
1348	North East	Nalerigu	Pentecost Road	1.03
1349	North East	Nalerigu	Nayiri Bmc Road	2.29
1350	North East	Nalerigu	Nayiri Link Road	0.37
1351	North East	Nalerigu	Bmc Road	1.12
1352	North East	Nalerigu	Hospital Road	0.48
1353	North East	Nalerigu	Nalerigu Main Road	4.93
1354	North East	Gambaga	Prisons Road	1.00
1355	North East	Gambaga	Gambaga Main Road and Links	6.85
	North East Total			31.54

NORTHERN REGION



TAMALE INTERCHANGE



ASPHALTIC OVERLAY IN YENDI



MINISTRY OF ROADS & HIGHWAYS

REGION/ACTIVITY	LENGTH (KM)
Northern	1,263.78
Asphalt Overlay	94.70
Bridge	3No.
Construction	98.00
Gravelling/Regravelling	838.72
Interchange	1No.
Partial Reconstruction	16.83
Reconstruction	38.00
Rehabilitation	147.53
Resealing	30.00

DETAILS OF COMPLETED PROJECTS BY REGIONS (JANUARY 2017 - DECEMBER 2022)

#	REGION	AGENCY	ACTIVITY	PROJECT DESCRIPTION	LENGTH (KM)	STATUS
261	Northern	DUR	Asphalt Overlay	Asphaltic Overlay of Selected Roads In the Northern Region	94.70	Completed
262	Northern	DFR	Bridge	Construction Of Bridge Over Rivers Degbegli (40M), Bukum (20M) & Likale (20M)	3NO.	Completed
263	Northern	GHA	Construction	Eastern Corrider Roads ; Lots 6	98.00	Completed
264	Northern	Various	Gravelling/Regravelling	Various	838.72	Completed
265	Northern	DUR	Interchange	Construction Of Tamale Interchange		Completed
266	Northern	DUR	Partial Reconstruction	Partial Reconstruction Of Selected Roads In Tamale (5.00Km)	4.11	Completed
267	Northern	GHA	Reconstruction	Reconstruction Of Kete Krachi - Kpandai- Napkayili Road (Km 88 -123) &Wulensi Town Roads ()3Km	38.00	Completed
268	Northern	DFR	Rehabilitation	Bavim Jn-Junshegu-Dalogyili	8.70	Completed
269	Northern	DFR	Rehabilitation	Bimbilla-Juo	20.70	Completed
270	Northern	DFR	Rehabilitation	Ghanasco Internal Road Ph.li	1.40	Completed

#	REGION	AGENCY	ACTIVITY	PROJECT DESCRIPTION	LENGTH (KM)	STATUS
271	Northern	DFR	Rehabilitation	Gundaa Jn-Gundaa Wala-Gbanjo	11.50	Completed
272	Northern	DFR	Rehabilitation	Gunmo-Kochim-Nwodua	5.80	Completed
273	Northern	DFR	Rehabilitation	Nakunga-Kpatinga F/Rd & Others(16.9Km)	16.90	Completed
274	Northern	DFR	Rehabilitation	Rehabilitation Of Fushila-Zanzugu-Yapala Feeder Road (4.30Km)	4.30	Completed
275	Northern	DFR	Rehabilitation	Rehabilitation Of Sang - Kpabia F/Rd	14.80	Completed
276	Northern	DFR	Rehabilitation	Rehabilitation Of Wulensi-Opijua Feeder Road	19.50	Completed
277	Northern	DFR	Rehabilitation	Sandu-Chankpem Jn	3.30	Completed
278	Northern	DFR	Rehabilitation	Sanzee-Cudjoe Abimash Farms	6.00	Completed
279	Northern	DFR	Rehabilitation	Warbogu-Suburini	9.30	Completed
280	Northern	DFR	Rehabilitation	Yangu-Dayudigili(13.0Km) & Kpnashie- Bogu(6.5Km)	19.50	Completed

#	REGION	AGENCY	ACTIVITY	PROJECT DESCRIPTION	LENGTH (KM)	STATUS
281	Northern	GHA	Resealing	Resealling Of Tamale-Yendi Road (30Km)	30.00	Completed
282	Northern	DUR	Rehabilitation	Rehabilitation Of Internal Roads On Uds Nyankpala Campus, Phase 1 - 4.67km	5.83	Completed
283	Northern	DUR	Partial Reconstruction	Datoyili-Foshegu-Gbilahibla-Manguli road 3km	3.00	Completed
284	Northern	DUR	Partial Reconstruction	Jakariyili Kpambegu Area roads 5km	5.00	Completed
285	Northern	DUR	Partial Reconstruction	Gurugu, Jisonayile Area roads 1.7km	1.70	Completed
286	Northern	DUR	Partial Reconstruction	Sonayili Main Road 1km	1.50	Completed
287	Northern	DUR	Partial Reconstruction	Sakasaka police Station Road 0.8km	0.80	Completed
288	Northern	DUR	Partial Reconstruction	Kalisco to Second ring 0.72km	0.72	Completed
	Northern Total				1263.78	

MINISTRY OF ROADS AND HIGHWAYS
REGIONAL BREAKDOWN OF COMPLETED ASPHALTIC OVERLAYS (2017 - 2022)

NO.	REGION	MUNICIPALITY	ROAD NAME	LENGTH (KM)
1356	Northern	Northern Command	Barrier Road	0.36
1357	Northern	Northern Command	Entry Road	0.10
1358	Northern	Northern Command	Exist Road	0.11
1359	Northern	Northern Command	Access Road 1	0.02
1360	Northern	Northern Command	Access Road 2	0.02
1361	Northern	Northern Command	Alhassan Gbanzaba Road	0.08
1362	Northern	Northern Command	Norrip Village Road	0.78
1363	Northern	Kamina Barracks	Presby Church Road	0.41
1364	Northern	Kamina Barracks	J.Hagan Road	0.24
1365	Northern	Kamina Barracks	Justice Opoku Hall Road	0.13
1366	Northern	Kamina Barracks	Cook (Mosque) Road	0.12
1367	Northern	Kamina Barracks	Ceremonial Road	0.97
1368	Northern	Kamina Barracks	Magazine Road	0.25
1369	Northern	Kamina Barracks	Qm-Mt Platoon Road	0.11
1370	Northern	Kamina Barracks	Jnr Rank Mess Road	0.10

NO.	REGION	MUNICIPALITY	ROAD NAME	LENGTH (KM)
1371	Northern	Kamina Barracks	Supply Depot Road	0.08
1372	Northern	Kamina Barracks	Co'S Extention Road	0.20
1373	Northern	Kamina Barracks	Co'S Office Road	0.03
1374	Northern	Kamina Barracks	Transformation Road	0.30
1375	Northern	Kamina Barracks	Paratech Road	0.31
1376	Northern	Kamina Barracks	Airforce Road	0.87
1377	Northern	Kamina Barracks	Catholic Road	0.20
1378	Northern	Kamina Barracks	Co'S Resident Road	0.32
1379	Northern	Kamina Barracks	Wo'S And Snco'S Road	0.15
1380	Northern	Kamina Barracks	Co'S Road (Basic School)	0.13
1381	Northern	Kamina Barracks	Rsm Road	0.49
1382	Northern	Kamina Barracks	Officer'S Mess Road	0.22
1383	Northern	Bawa Barracks ABF	Aiport Vip Road	0.08
1384	Northern	Bawa Barracks ABF	Airpot Parking Area Exit Road	0.01
1385	Northern	Bawa Barracks ABF	Airpot Parking Area Entry Road	0.01

MINISTRY OF ROADS AND HIGHWAYS						
REGION	REGIONAL BREAKDOWN OF COMPLETED ASPHALTIC OVERLAYS (2017 -2022)					
REGION	MUNICIPALITY	ROAD NAME	LENG			

NO.	REGION	MUNICIPALITY	ROAD NAME	LENGTH (KM)
1386	Northern	Bawa Barracks ABF	Florida - Newyork Road	0.15
1387	Northern	Tamale	Tamasco - Batco - Tatu Road	1.96
1388	Northern	Tamale	Aliu Mahama Road	0.98
1389	Northern	Tamale	Tatco - Tamasco Road	1.74
1390	Northern	Tamale	Ibn Chambas Road	0.59
1391	Northern	Tamale	Tatu Main Road	1.88
1392	Northern	Tamale	Choggu Roundabout - Gurugu (Kumbungu Road)	4.42
1393	Northern	Tamale	Choggu Roundabout - Stadium Roundabout	1.71
1394	Northern	Tamale	Sagnarigu Main Road	2.20
1395	Northern	Tamale	Stadium Rabout - Old Airport	0.53
1396	Northern	Tamale	Fire Sevice - Old Airport Road	0.59
1397	Northern	Tamale	Stadium Roundabout - Abedi Pele Roundabout	0.68
1398	Northern	Tamale	Abedi Pele Roundabout - Fire Service - Bisco Road	1.59
1399	Northern	Tamale	Hurlingham Road	1.23
1400	Northern	Tamale	Sawaba Road (From Industrial Area Through Nyohini)	3.67

NO.	REGION	MUNICIPALITY	ROAD NAME	LENGTH (KM)
1401	Northern	Tamale	Sawaba – Industrial Area Link	0.66
1402	Northern	Tamale	Bielpela Road	1.03
1403	Northern	Tamale	Housa Zongo – Bielpela - Kpakpayili	2.55
1404	Northern	Tamale	Liberation Road	1.61
1405	Northern	Tamale	Lousevile Road	0.46
1406	Northern	Tamale	Sagni Road	1.58
1407	Northern	Tamale	Sakasaka Quarters Road	0.08
1408	Northern	Tamale	Industrial Area Road	1.93
1409	Northern	Tamale	Mariam Hotel Road	0.87
1410	Northern	Tamale	Gumani Last Stop(Barclays Bank - Old Karaga Road	1.10
1411	Northern	Tamale	Old Assemble Road	0.88
1412	Northern	Tamale	T-Poly	0.34
1413	Northern	Yendi	Broadcasting Road	1.81
1414	Northern	Yendi	Broadcasting – Chief Palace Road Link	0.33
1415	Northern	Yendi	Police Quarters Road	0.17

NO.	REGION	MUNICIPALITY	ROAD NAME	LENGTH (KM)
1416	Northern	Yendi	Chief Palace Road	1.94
1417	Northern	Yendi	Chief Palace – Secondary School Road Link	1.14
1418	Northern	Yendi	Muntia Road	1.34
1419	Northern	Tamale	Sawaba - Nyohini area Roads and links	19.40
1420	Northern	Tamale	Cbd Road 08 - Bishop Road	0.44
1421	Northern	Tamale	Cbd Road 9 - Armor Regiment Road	0.18
1422	Northern	Tamale	Choggu Roundabout	0.17
1423	Northern	Tamale	Abedi-Pele Roundabout	0.17
1424	Northern	Tamale	Lamashegu Roundabout	0.17
1425	Northern	Tamale	Tpoly Main Road	0.68
1426	Northern	Tamale	Lamashegu Police Station	0.09
1427	Northern	Tamale	Liberation Road Junction	0.02
1428	Northern	Tamale	Northern Command Hq Main Road	0.35
1429	Northern	Tamale	Northern Command - Entry Road	0.10
1430	Northern	Tamale	Northern Command - Exit Road	0.10

NO.	REGION	MUNICIPALITY	ROAD NAME	LENGTH (KM)
1431	Northern	Tamale	Northern Command - Access Road 1	0.02
1432	Northern	Tamale	Northern Command - Access Road 2	0.01
1433	Northern	Tamale	Northern Command - Alhassan Gbanzaba Road	0.08
1434	Northern	Tamale	Northern Command - Parade Grounds	0.27
1435	Northern	Tamale	Norrip Village Road	0.71
1436	Northern	Tamale	Norrip Village Link Road	0.01
1437	Northern	Tamale	Dur Main Road	0.13
1438	Northern	Tamale	Nanton Road	2.82
1439	Northern	Tamale	Police Service Drive	0.54
1440	Northern	Tamale	Prison Link Road	0.13
1441	Northern	Tamale	Prison Forecourt	0.02
1442	Northern	Tamale	Regional Police Headquarter	0.15
1443	Northern	Tamale	Kamina Barracks - Presby Church Road	0.41
1444	Northern	Tamale	Kamina Barracks - J. Hagan Road	0.24
1445	Northern	Tamale	Kamina Barracks - Justice Opoku Hall Road	0.14

NO.	REGION	MUNICIPALITY	ROAD NAME	LENGTH (KM)
1446	Northern	Tamale	Kamina Barracks - Cook (Mosque) Road	0.12
1447	Northern	Tamale	Kamina Barracks - Ceremonial Road	0.97
1448	Northern	Tamale	Kamina Barracks - Magazine Road	0.25
1449	Northern	Tamale	Kamina Barracks - Qm-Mt Platoon Road	0.11
1450	Northern	Tamale	Kamina Barracks - Jnr. Rank Mess Road	0.10
1451	Northern	Tamale	Kamina Barracks - Supply Dept Road	0.07
1452	Northern	Tamale	Kamina Barracks - Parade Grounds	0.13
1453	Northern	Tamale	Kamina Barracks - Market Square	0.35
1454	Northern	Tamale	Kamina Barracks - Mosque Square	0.04
1455	Northern	Tamale	Kamina Barracks - Mt Platoon Yard	0.47
1456	Northern	Tamale	Kamina Barracks - Quartermaster Yard	0.17
1457	Northern	Tamale	Kamina Barracks - Wo'S & Snco'S Mess	0.06
1458	Northern	Tamale	Kamina Barracks - Magazine Square	0.02
1459	Northern	Tamale	Bawa Barracks 69 Abf - Co'S Extention Road	0.20
1460	Northern	Tamale	Bawa Barracks 69 Abf - Officers'S Mess Roads	0.22

NO.	REGION	MUNICIPALITY	ROAD NAME	LENGTH (KM)
1461	Northern	Tamale	Bawa Barracks 69 Abf - Transformer Road	0.31
1462	Northern	Tamale	Bawa Barracks 69 Abf - Paratech Road	0.31
1463	Northern	Tamale	Bawa Barracks 69 Abf - Airforce Road	0.87
1464	Northern	Tamale	Bawa Barracks 69 Abf - Co'S Resident Road	0.34
1465	Northern	Tamale	Bawa Barracks 69 Abf - Wo'S & Snco'S Road	0.15
1466	Northern	Tamale	Bawa Barracks 69 Abf - Co'S Road (Basic School)	0.13
1467	Northern	Tamale	Bawa Barracks 69 Abf - Rsm Road	0.49
1468	Northern	Tamale	Bawa Barracks 69 Abf - Officer'S Mess Compound	0.16
1469	Northern	Tamale	Bawa Barracks 69 Abf - Co'S Office Compound	0.09
1470	Northern	Tamale	Bawa Barracks 69 Abf - Co'S Resident Compound	0.12
1471	Northern	Tamale	Bawa Barracks 69 Abf - Parade Grounds	1.43
1472	Northern	Tamale	Bawa Barracks 69 Abf - Catholic Arena Road	0.16
1473	Northern	Tamale	Bawa Barracks Afb - Airport Vip Road	0.07
1474	Northern	Tamale	Bawa Barracks Afb - Florida New York Road	0.15
1475	Northern	Tamale	Bawa Barracks Afb - Airport Parking Area	0.62

MINISTRY OF ROADS AND HIGHWAYS	
REGIONAL BREAKDOWN OF COMPLETED ASPHALTIC OVERLAYS (2017 - 2022)	

REGIONAL BREAKDOWN OF COMPLETED ASPHALTIC OVERLAYS (2017 -2022)						
NO.	REGION	MUNICIPALITY	ROAD NAME	LENGTH (KM)		
1476	Northern	Tamale	Interchange Area Works	1.83		
1477	Northern	Tamale	Dagomba Road	0.27		
1478	Northern	Tamale	Melcom Road	0.21		
1479	Northern	Tamale	Bank Of Ghana Road	0.34		
1480	Northern	Tamale	Vodafone Road	0.13		
1481	Northern	Tamale	Bank Of Africa Road	0.14		
1482	Northern	Tamale	Absca-Central Mosque Road	0.21		
1483	Northern	Tamale	Chief Palace Roundabout	0.22		
1484	Northern	Tamale	Mosque Roundabout	0.12		
1485	Northern	Tamale	Melcom Roundabout	0.08		

NO.	REGION	MUNICIPALITY	ROAD NAME	LENGTH (KM)
1486	Northern	Tamale	Sharp Corner Road	0.17
1487	Northern	Tamale	Goil-Pk Road (Road 1)	0.33
1488	Northern	Tamale	Bolga-Stc Road (Road 2)	0.33
1489	Northern	Tamale	Melcom-Hospital Road (Road 3)	0.51
1490	Northern	Tamale	Vodafone-Hospital Road (Road 4)	0.52
1491	Northern	Tamale	Vodafone Taxi Rank Road (Road 5)	0.27
1492	Northern	Tamale	Taxi Rank-Central Mosque Road (Road 6)	0.21
1493	Northern	Tamale	Bank Of Africa-Central Mosque Road (Road 7)	0.21
1494	Northern	Tamale	Point 7-Central Mosque Road	0.17
1495	Northern	Tamale	Picona-Central Mosque Road (Road 8)	0.11
1496	Northern	Tamale	Bank Of Africa-Chief Palace Road (Road 9)	0.22
1497	Northern	Tamale	Central Mosque-Chief Palace Roundabout (Road 10)	0.21
1498	Northern	Tamale	Buipela Link Road (Road 11)	0.24
1499	Northern	Tamale	Taxi Rank	0.48
	Northern Total			94.70

OTI REGION



CONSTRUCTION OF HOHOE – JASIKAN – DODO PEPESU (56.4KM)









REHABILITATION OF NKONYA WURAPONG-KWAMIKROM ROAD





MINISTRY OF ROADS & HIGHWAYS

REGION/ACTIVITY	LENGTH (KM)
Oti	455.40
Construction	56.40
Gravelling/Regravelling	261.00
Reconstruction	40.00
Rehabilitation	21.00
Upgrading/Surfacing	77.00

DETAILS OF COMPLETED PROJECTS BY REGIONS (JANUARY 2017 - DECEMBER 2022)

#	REGION	AGENCY	ACTIVITY	PROJECT DESCRIPTION	LENGTH (KM)	STATUS
289	Oti	GHA	Construction	Construction Of Jasikan - Dodo Pepeso Road	56.40	Completed
290	Oti	Various	Gravelling/Regravelling	Various	261.00	Completed
291	Oti	GHA	Reconstruction	Reconstruction Of Kete Krachi – Kpandai – Nakpanyili Road (Km 51 – 88) And Kpandai Town Roads (3Km)	40.00	Completed
292	Oti	GHA	Rehabilitation	Rehabilitation Of Nkonya Wurapong - Kwamikrom (21Km) (Kpando - Worawora Road (Km 21+00 - 42+00)	21.00	Completed
293	Oti	GHA	Upgrading/Surfacing	Upgrading Of Borae Jn Dodiokorpe Road (Km 11.05 - 28.05)	17.00	Completed
294	Oti	DFR	Upgrading/Surfacing	Asukawkaw - Akrokrowa	4.00	Completed
295	Oti	DFR	Upgrading/Surfacing	Likpe - Matse - Dzolu Feeder Road	8.00	Substantially Completed
296	Oti	DFR	Upgrading/Surfacing	Nkwanta - Chillinga	11.00	Substantially Completed
297	Oti	GHA	Upgrading/Surfacing	Upgrading of Kete - Krachi - Buya Road (KM 10- 30)	20.00	Completed
298	Oti	GHA	Upgrading/Surfacing	Upgrading Of Kete - Krachi - Buya Road (Km 30 - 56.90)	26.9	Completed
299	Oti	GHA	Upgrading/Surfacing	Upgrading Of Borae Jn Dodiokorpe Road (Km 11.05 - 28.05)	17.00	Completed
	Oti Total				455.40	

SAVANNA REGION



CONSTRUCTION OF BINJAI-FUFULSO ROAD



ASPHALTIC OVERLAY IN DAMANGO





MINISTRY OF ROADS & HIGHWAYS

REGION/ACTIVITY	LENGTH (KM)
Savanna	433.49
Asphalt Overlay	9.27
Construction	35.00
Gravelling/Regravelling	314.00
Rehabilitation	68.10
Upgrading/Surfacing	7.12

DETAILS OF COMPLETED PROJECTS BY REGIONS (JANUARY 2017 - DECEMBER 2022)

#	REGION	AGENCY	ACTIVITY	PROJECT DESCRIPTION	LENGTH (KM)	STATUS
300	Savanna	DUR	Asphalt Overlay	Asphaltic Overlay of Selected Roads In the Savanna Region	9.27	Completed
301	Savanna	GHA	Construction	Construction of Binjai - Fufulso Road	35.00	Completed
302	Savanna	Various	Gravelling/Regravelling	Various	314.00	Completed
303	Savanna	DFR	Rehabilitation	Damongo - Kpiri	8.00	Completed
304	Savanna	DFR	Rehabilitation	Minor Spot Improvement Of Gando-Gbegu Feeder Road Ph.V (Km: 12+000-13+800)	1.80	Completed
305	Savanna	DFR	Rehabilitation	Minor Spot Improvement Of Jilo-Nyantin- Dabope-Jinlo Loop Feeder Road Ph.I (Km:0+000-6+500)	6.50	Completed
306	Savanna	DFR	Rehabilitation	Minor Spot Improvement Of Jilo-Nyantin- Dabope-Jinlo Loop Feeder Road Ph.li (Km:6+500-13+000)	6.50	Completed
307	Savanna	DFR	Rehabilitation	Minor Spot Improvement Of Jilo-Nyantin- Dabope-Jinlo Loop Feeder Road Ph.Iv (Km:19+500-26+000)	6.50	Completed
308	Savanna	DFR	Rehabilitation	Minor Spot Improvement Of Mankuma- Kinasibi Feeder Road (13.50Km)	13.50	Completed
309	Savanna	DFR	Rehabilitation	Minor Spot Improvement Of Vogyili – Kpinchila Feeder Road (12.30Km)	12.30	Completed

#	REGION	AGENCY	ACTIVITY	PROJECT DESCRIPTION	LENGTH (KM)	STATUS
310	Savanna	DFR	Rehabilitation	Minor Spot Improvement Of Yepale- Kpashegu-Chagbumi Feeder Road Ph.I (Km:0+000-3+500)	3.50	Completed
311	Savanna	DFR	Rehabilitation	Minor Spot Improvement Of Yepale- Kpashegu-Chagbumi Feeder Road Ph.lv (Km:10+500-14+000)	3.50	Completed
312	Savanna	DFR	Rehabilitation	Spot Improvement Of Kakoshie - Kalampor Feeder Road (6.00Km)	6.00	Completed
313	Savanna	DUR	Upgrading/Surfacing	Upgrading Of Bole Town Roads And Rehabilitation Of Cocoa Research Institute Road (5.5km)	5.50	Completed
314	Savanna	DUR	Upgrading/Surfacing	Upgrading Of Assa Guest House, Gbc Green Lodge Area Roads, Bole (1.1km)	1.62	Completed
	Savanna Total				433.49	

MINISTRY OF ROADS AND HIGHWAYS	
REGIONAL BREAKDOWN OF COMPLETED ASPHALTIC OVERLAYS (2017 -2022)	

	REGIONAL BREAKDOWN OF COMPLETED ASPHALTIC OVERLAYS (2017 -2022)					
NO.	REGION	MUNICIPALITY	ROAD NAME	LENGTH (KM)		
1500	Savannah	Damongo	Damongo Highstreet	5.00		
1501	Savannah	Damongo	Regional Coordinating Council Road	0.22		
1502	Savannah	Damongo	Hospital Road 1A	2.21		
1503	Savannah	Damongo	Hospital Road 1B	0.10		
1504	Savannah	Damongo	Hospital Road 1D	0.53		
1505	Savannah	Damongo	Hospital Road 2A	0.23		
1506	Savannah	Damongo	Hospital Road 2B	0.77		
1507	Savannah	Damongo	Damongo Ghana Highways Office Road	0.16		
1508	Savannah	Damongo	Damongo Dass Road 4 - Dass Link	0.06		
	Savannah Total			9.27		

UPPER FAST REGION



DONINGA BRIDGE – UPPER EAST REGION



Page 195 of 231

MINISTRY OF ROADS & HIGHWAYS

REGION/ACTIVITY	LENGTH (KM)
Upper East	624.97
Asphalt Overlay	25.25
Bridge	5No.
Construction	108.40
Gravelling/Regravelling	258.40
Partial Reconstruction	12.50
Rehabilitation	212.42
Upgrading/Surfacing	8.00

DETAILS OF COMPLETED PROJECTS BY REGIONS (JANUARY 2017 - DECEMBER 2022)

#	REGION	AGENCY	ACTIVITY	PROJECT DESCRIPTION	LENGTH (KM)	STATUS
315	Upper East	DUR	Asphalt Overlay	Asphaltic Overlay of Selected Roads In the Upper East Region	25.25	Completed
316	Upper East	GHA	Bridge	Construction Of Bridges In Northern Ghana - Doninga		Completed
317	Upper East	GHA	Bridge	Construction Of Bridges In Northern Ghana - Kulungugu		Completed
318	Upper East	GHA	Bridge	Construction Of Bridges In Northern Ghana - Sisilli		Completed
319	Upper East	GHA	Bridge	Construction Of Bridges In Northern Ghana- Garu 1 & 2		Completed
320	Upper East	GHA	Construction	Construction Of Bolgatanga - Bawku - Polimakom Road (117.94Km)	83.40	Completed
321	Upper East	GHA	Construction	Construction Of Navrongo - Tumu Road (25.0Km)	25.00	Completed
322	Upper East	Various	Gravelling/Regravelling	Various	258.40	Completed
323	Upper East	GHA	Partial Reconstruction	Partial Reconstruction Of Bolgatanga - Bawku Road (12.5Km)	12.50	Completed
324	Upper East	DFR	Rehabilitation	Ghanadaa-Apatanga Farms- Akasaringa Feeder Road (14.20	14.20	Completed

#	REGION	AGENCY	ACTIVITY	PROJECT DESCRIPTION	LENGTH (KM)	STATUS
325	Upper East	DFR	Rehabilitation	Kulbia-Yebongo Feeder Road & Others (22.21Km)	22.21	Completed
326	Upper East	DFR	Rehabilitation	Rehabilitation Of Balungu - Longu - Vea Feeder Road & Others (38.50Km)	38.50	Completed
327	Upper East	DFR	Rehabilitation	Rehabilitation Of Paga - Sirigu Feeder Road & Other (Doba - Gigabania F/R) (27.90Km)	27.90	Completed
328	Upper East	GHA	Rehabilitation	Rehabilitation Of Selected Roads In Uer , Navrongo - Tono Junction, Bolga - Bongo & Winkongo - Tongo Road (16.2Km) & V. O. No 1 (8.00Km)	24.20	Completed
329	Upper East	DFR	Rehabilitation	Zamsa- Gobsa- Chansa Feeder Road	7.10	Completed
330	Upper East	DFR	Rehabilitation	Spot Yorogo-Borgrigor 7.2Km Feeder Road	7.20	Completed
331	Upper East	DFR	Rehabilitation	Spot Improvement Of Ghanadaa-Apatanga Farms- Akasaringa Feeder Road (14.20Km)	14.30	Completed
332	Upper East	DFR	Rehabilitation	Spot Improvement Of Kagrago - Gagbiri Feeder Road & Others (Kukori - Boya - Shakom - Zebilla & Bugri - Tempane F/R) (25.7Km)	27.50	Completed
333	Upper East	DFR	Rehabilitation	Spot Improvement Of Kulbia-Yebongo Feeder Road & Others (22.21Km)	22.21	Completed
334	Upper East	DFR	Rehabilitation	Spot Improvement Of Zamsa-Gobsa- Chansa F/R (7.10Km)	7.10	Completed
335	Upper East	DFR	Upgrading/Surfacing	Butiminous Surfacing Of Navrongo - Tono Feeder Road (8.00Km)	8.00	Completed
	Upper East Total				624.97	

MINISTRY OF ROADS AND HIGHWAYS
REGIONAL BREAKDOWN OF COMPLETED ASPHALTIC OVERLAYS (2017 -2022)

NO.	REGION	MUNICIPALITY	ROAD NAME	LENGTH (KM)
1509	Upper East	Bolgatanga	Ayia Street	0.30
1510	Upper East	Bolgatanga	Atulba Street (Ssnit - Adb Rd)	1.20
1511	Upper East	Bolgatanga	Daportindongo Road	1.20
1512	Upper East	Bolgatanga	Skin Link	0.20
1513	Upper East	Bolgatanga	Tindaa Zoko Road (Stadium Road)	1.20
1514	Upper East	Bolgatanga	Library Road	1.10
1515	Upper East	Bolgatanga	Tanzui Road	1.10
1516	Upper East	Navrongo	Kologo Naga Road (Uds Road)	2.50
1517	Upper East	Navrongo	Mission Link (John Bosco Catholic Church)	1.40
1518	Upper East	Navrongo	Cinema Road (Behind Prison)	0.40
1519	Upper East	Bolgatanga	Hospital Road	0.90
1520	Upper East	Bolgatanga	Rcc Road	1.10
1521	Upper East	Bolgatanga	Bolgatanga-Bawku Main Road	1.60
1522	Upper East	Bolgatanga	Rcc/Residency Road	1.50
1523	Upper East	Bolgatanga	Regional Hospital Road	0.40

NO.	REGION	MUNICIPALITY	ROAD NAME	LENGTH (KM)
1524	Upper East	Bolgatanga East (Zuarungu)	Dvla Road	0.80
1525	Upper East	Bawku	Bolgatanga-Bawku Main Road	1.10
1526	Upper East	Navrongo	Navasco Campus Roads	0.20
1527	Upper East	Bolgatanga	Dvla - Zualugu Road	2.40
1528	Upper East	Bolgatanga	Bolga - Bawku Road	1.75
1529	Upper East	Bawku	Bawku Town Roads	2.90
	Upper East Total			25.25

UPPER WEST REGION



UPGRADING OF NADOWLI-LAWRA-HAMILE



Page 202 of 231

MINISTRY OF ROADS & HIGHWAYS

REGION/ACTIVITY	LENGTH (KM)
Upper West	394.57
Asphalt Overlay	3.55
Bridge	2No.
Construction	10.00
Gravelling/Regravelling	260.20
Rehabilitation	30.90
Resealing	10.00
Upgrading/Surfacing	79.92

DETAILS OF COMPLETED PROJECTS BY REGIONS (JANUARY 2017 - DECEMBER 2022)

#	REGION	AGENCY	ACTIVITY	PROJECT DESCRIPTION	LENGTH (KM)	STATUS
336	Upper West	DUR	Asphalt Overlay	Asphaltic Overlay of Selected Roads In the Upper West Region	3.55	Completed
337	Upper West	DFR	Bridge	The Ambarala Bridge Over River Ambarala On Route No. Ir11/06 (Bulenga- Yaala-Kundungu), (75 M In Length)		Completed
338	Upper West	DFR	Bridge	The Kulun Bridge Over River Kulpawn On Route No. Ir11/06 (Bulenga-Yaala- Kundugu Road). (100M In Length)		Completed
339	Upper West	GHA	Construction	Construction Of Wa-Han Road	10.00	Completed
340	Upper West	Various	Gravelling/Regravelling	Various	260.20	Completed
341	Upper West	DFR	Rehabilitation	Emergency Rehabilitation Of Jawia-Gorima	6.70	Completed
342	Upper West	DFR	Rehabilitation	Emergency Rehabilitation Of Jeffisi-Timmie	6.50	Completed
343	Upper West	DFR	Rehabilitation	Kaleo-Sankana-Takpo	12.50	Completed
344	Upper West	GHA	Resealing	Resealing Of Wa - Fian - Han Road (Km0-5) Lot 3	5.00	Completed
345	Upper West	GHA	Resealing	Resealing Of Wa - Nadowli - Jirapa	5.00	Completed

#	REGION	AGENCY	ACTIVITY	PROJECT DESCRIPTION	LENGTH (KM)	STATUS
346	Upper West	DFR	Rehabilitation	Spot Improvement Of Wiro JncWiro Ph. I	5.20	Completed
347	Upper West	DFR	Upgrading/Surfacing	Surfacing Of Jirapa-Babile	5.50	Completed
348	Upper West	DFR	Upgrading/Surfacing	Surfacing Of Kaleo-Sankana-Takpo	12.50	Completed
349	Upper West	DFR	Upgrading/Surfacing	Surfacing Of Wa-Vieri	9.32	Completed
350	Upper West	GHA	Upgrading/Surfacing	Upgrading Of Fian-Wahabu 10Km Lot 2	10.00	Completed
351	Upper West	GHA	Upgrading/Surfacing	Upgrading Of Nadwoli-Lawra-Hamile Km 45- 87.6 Lot 8	42.60	Completed
	Upper West Total				394.57	

NO.	REGION	MUNICIPALITY	ROAD NAME	LENGTH (KM)
1530	Upper West	Wa	Ring Road (Hosp.Jtn. To T-Junction)	2.75
1531	Upper West	Wa	Police Stn. R/A To Busa Junction	0.80
	Upper West Total			3.55

VOLTA REGION



CONSTRUCTION OF 175M SPAN STEEL BRIDGE NO.VR/B/01 ON AGBENOXOE-DAFOR FEEDER ROAD



Page 208 of 231

MINISTRY OF ROADS & HIGHWAYS

REGION/ACTIVITY	LENGTH (KM)
Volta	467.15
Asphalt Overlay	9.29
Bridge	6No.
Construction	15.52
Gravelling/Regravelling	319.00
Rehabilitation	0.60
Resealing	5.00
Upgrading/Surfacing	117.74

DETAILS OF COMPLETED PROJECTS BY REGIONS (JANUARY 2017 - DECEMBER 2022)

#	REGION	AGENCY	ACTIVITY	PROJECT DESCRIPTION	LENGTH (KM)	STATUS
352	Volta	DUR	Rehabilitation	Access to Youth Center	0.60	Completed
353	Volta	DUR	Asphalt Overlay	Asphalt Overlay Of Selected Arterial And Collector Roads In Hohoe Municipality	9.29	Completed
354	Volta	DFR	Upgrading/Surfacing	Bitumen Surfacing Of Akwettey-Adaklu - Waya	15.60	Substantially Completed
355	Volta	DFR	Upgrading/Surfacing	Bitumen Surfacing Of Yorkitikpo-Kpoviadzi- Trepe	12.00	Completed
356	Volta	DFR	Upgrading/Surfacing	Bume-Danyigba-Anforga(7.2km),Danyigba Town Roads(2.3km),Dra- Sabadu(3.6km),Bume-Agata(2.8km)	15.90	Substantially Completed
357	Volta	DFR	Bridge	Construction Of 175M Span Steel Bridge No.Vr/B/01 On Agbenoxoe-Dafor Feeder Road		Completed
358	Volta	DFR	Bridge	Construction of 70m span steel Bridge No.VR/B/02 ON GALOSOTA-BOMINGO Feeder Road		Substantially Completed
359	Volta	DFR	Bridge	Construction of 20m,30m,20m and 25m span steel Bridges on Nkwanta-Kue,New Baika-New Ayoma,Kpogadzi-Awekpeta and Dededo-Abutia feeder Roads respectively		Substantially Completed
360	Volta	DUR	Construction	Ho Main Road Dualization (Sokode - Civic Center) 10km	7.00	SubstantiallyCompleted
361	Volta	DFR	Upgrading/Surfacing	Kpando - Alavanyo - kpeme	27.70	Substantially Completed

#	REGION	AGENCY	ACTIVITY	PROJECT DESCRIPTION	LENGTH (KM)	STATUS
362	Volta	GHA	Resealing	Resealing Of Ho-Denu Road (Km 12.45- 17.45) - Lot 3	5.00	Completed
363	Volta	DFR	Upgrading/Surfacing	Spot Improvement Of Beh -Agbesia - Adakpakope	5.40	Completed
364	Volta	GHA	Upgrading/Surfacing	Upgrading Of Golokwati - Wli Raod (Km 10 - 27)	17.00	Completed
365	Volta	DUR	Upgrading/Surfacing	Upgrading Of Klefe Town Roads	2.44	Completed
366	Volta	DFR	Upgrading/Surfacing	Upgrading To Bitumen Surface Of liati Agbonyira -Fodome Ahor Feeder Road Phii	9.70	Completed
367	Volta	Various	Gravelling/Regravelling	Various	319.00	Completed
368	Volta	DFR	Upgrading/Surfacing	Yorkitikpo-Kpoviadzi-Trepe	12.00	Substantially Completed
	Volta Total				467.15	


NO.	REGION	MUNICIPALITY	ROAD NAME	LENGTH (KM)
1532	Volta	Hohoe	St Francis College Of Education Campus Roads	1.04
1533	Volta	Hohoe	Hohoe – Likpe	1.78
1534	Volta	Hohoe	Kpeme High Street	0.57
1535	Volta	Hohoe	Togbe Dze	0.18
1536	Volta	Hohoe	Kpeme Area Roads (Access At Km 0+034)	0.03
1537	Volta	Hohoe	Kpeme Area Roads (Access At Km 0+094)	0.04
1538	Volta	Hohoe	Togbe Dze Link	0.14
1539	Volta	Hohoe	Togbe Worde	0.27
1540	Volta	Hohoe	Togbe Adzima	0.63
1541	Volta	Hohoe	Calvary Street	0.11
1542	Volta	Hohoe	St Augustines Street	0.18
1543	Volta	Hohoe	Mamaga Street	0.90
1544	Volta	Hohoe	Togbega Gabusu Street	0.40
1545	Volta	Hohoe	Access	0.05
1546	Volta	Hohoe	Rev Et Adiku Street	0.06


NO.	REGION	MUNICIPALITY	ROAD NAME	LENGTH (KM)
1547	Volta	Hohoe	Sankis Street	0.37
1548	Volta	Hohoe	Sda Street/ Yoofi Link	0.55
1549	Volta	Hohoe	Revival Street	0.03
1550	Volta	Hohoe	Togbe Dokpo Road	0.01
1551	Volta	Hohoe	Amega Martin Street	0.05
1552	Volta	Hohoe	Ep Church/ Bremen Mission Street	0.23
1553	Volta	Hohoe	Rev Seegher Street	0.24
1554	Volta	Hohoe	Pentecost Road	0.43
1555	Volta	Hohoe	Byplan Road 1	0.16
1556	Volta	Hohoe	Byplan Road 2	0.18
1557	Volta	Hohoe	Vule Street	0.42
1558	Volta	Hohoe	Ayim Street	0.25
	Volta Total			9.29

WESTERN REGION



ASPHALTIC OVERLAY IN SEKONDI





Page 215 of 231

MINISTRY OF ROADS & HIGHWAYS

REGION/ACTIVITY	LENGTH (KM)
Western	692.16
Asphalt Overlay	69.98
Construction	67.50
Gravelling/Regravelling	263.00
Rehabilitation	45.80
Upgrading/Surfacing	245.88

DETAILS OF COMPLETED PROJECTS BY REGIONS (JANUARY 2017 - DECEMBER 2022)

#	REGION	AGENCY	ACTIVITY	PROJECT DESCRIPTION	LENGTH (KM)	STATUS
369	Western	DUR	Asphalt Overlay	Asphaltic Overlay of Selected Roads In the Western Region	69.98	Completed
370	Western	GHA	Construction	Construction Of Asphaltic Concrete Road (Road Surfacing Only (Lot 1,2 & 3) From Tarkwa And Damang - # Lsc 1220	39.80	Completed
371	Western	DUR	Construction	Dualisation Of Kansawurodo By-Pass, Phase 3	8.50	Completed
372	Western	Various	Gravelling/Regravelling	Various	263.00	Completed
373	Western	DFR	Rehabilitation	Rehabilitation Of Asaasetre - Gyampre Jn. Ph I (Km 0.00 - 7.04)	7.04	Completed
374	Western	DFR	Rehabilitation	Rehabilitation Of Asaasetre - Gyampre Jn. Ph li(Km 7.04 - 15.04)	8.00	Completed
375	Western	DFR	Rehabilitation	Rehabilitation Of Asaasetre - Gyampre Jn. Ph lii(Km 15.04 - 21.10)	6.06	Completed
376	Western	DFR	Rehabilitation	Rehabilitation Of Hiamatuo - Appiakrom & Other Feeder Road (16.00Km)	16.00	Completed
377	Western	DFR	Rehabilitation	Spot Improvement Of Mpohor - Obrayebona 'T' Jn Feeder Road (8.70Km)	8.70	Completed
378	Western	DFR	Upgrading/Surfacing	Bitumen Surface Dressing Of Alabokazo- Ekwei-Tikobo No.1 Phase 1	36.00	Completed

#	REGION	AGENCY	ACTIVITY	PROJECT DESCRIPTION	LENGTH (KM)	STATUS
379	Western	DFR	Upgrading/Surfacing	Bitumen Surface Dressing Of Alabokazo- Ekwei-Tikobo No.1 Phase 2	38.28	Completed
380	Western	DFR	Upgrading/Surfacing	Butiminous Surfacing Of Aiyinase- Kwesikrom Feeder Road (Km 4.00-27.00)	23.00	Completed
381	Western	DFR	Upgrading/Surfacing	Butiminous Surfacing Of Tikobo No.1- Elenda Wharf Feeder Road	11.30	Completed
382	Western	DUR	Upgrading/Surfacing	Emergency Upgrading Of Selected Arterial And Critical Collector Roads In Five Towns Within The Gas Enclave	29.89	Completed
383	Western	DFR	Upgrading/Surfacing	Surface Dressing Of Shama Town Roads and other	6.30	Completed
384	Western	DUR	Upgrading/Surfacing	Upgrading Of Access To Tarkwa New Hospital Road Phase 2	7.80	Completed
385	Western	DUR	Upgrading/Surfacing	Upgrading Of Anaji Critical Collectors, Race Course And Dupaul Area Roads	10.55	Completed
386	Western	GHA	Upgrading/Surfacing	Upgrading Of Daboase -Atieku Road (Km 33-59) Lot 2	26.00	Completed
387	Western	DUR	Upgrading/Surfacing	Upgrading Of Prestea/Hemang Town Roads	10.00	Completed
388	Western	GHA	Upgrading/Surfacing	Upgrading Of Tarkwa – Aboso – Huni Valley – Damang Road Lot 2	17.00	Completed

#	REGION	AGENCY	ACTIVITY	PROJECT DESCRIPTION	LENGTH (KM)	STATUS
389	Western	DUR	Upgrading/Surfacing	Upgrading Of West Tanokrom Critical Collectors	5.46	Completed
390	Western	DFR	Upgrading/Surfacing	Upgrading To Bituminous Surfacing Of Wassa Akropong - Adansi Ph. 1 (Km 6.00 - 6.00)	6.00	Completed
391	Western	GHA	Construction	Enchi - Dadieso	30.00	Completed
392	Western	DUR	Upgrading/Surfacing	Upgrading of Selected Roads in Essikado- Ketan Sub-Metro Lot 1	3.50	Completed
393	Western	DUR	Upgrading/Surfacing	Upgrading of Selected Roads in Essikado- Ketan Sub-Metro Lot 2	4.00	Completed
	Western Total				692.16	

MINISTRY OF ROADS AND HIGHWAYS
REGIONAL BREAKDOWN OF COMPLETED ASPHALTIC OVERLAYS (2017 - 2022)

NO.	REGION	MUNICIPALITY	ROAD NAME	LENGTH (KM)
1559	Western	Sekondi Takoradi	Ketan Road	3.21
1560	Western	Sekondi Takoradi	Ketan Prisons Road	0.62
1561	Western	Sekondi Takoradi	Poase Road	3.60
1562	Western	Sekondi Takoradi	Fish Road-Sekondi	0.19
1563	Western	Sekondi Takoradi	Electricity Road	0.34
1564	Western	Sekondi Takoradi	Bissue Avenue (European Town)	0.60
1565	Western	Sekondi Takoradi	Mercer Street (European Town)	0.33
1566	Western	Sekondi Takoradi	Ahantaman Close I & Ii	1.03
1567	Western	Sekondi Takoradi	Essipon Stadium Roads	1.63
1568	Western	Sekondi Takoradi	Naval Base Officer'S Mess	0.30
1569	Western	Sekondi Takoradi	Kwamina Ntsin Road	0.90
1570	Western	Sekondi Takoradi	Kwesimintsim Polyclinic Roads	0.30
1571	Western	Sekondi Takoradi	Ahmaddiya Street	0.28
1572	Western	Sekondi Takoradi	Vodafon Road	0.28
1573	Western	Sekondi Takoradi	Gsts Roads	0.71

NO.	REGION	MUNICIPALITY	ROAD NAME	LENGTH (KM)
1574	Western	Sekondi Takoradi	Takoradi Technical University Roads	0.89
1575	Western	Sekondi Takoradi	Takoradi Market Circle Loop	0.81
1576	Western	Sekondi Takoradi	Airforce Training School	1.42
1577	Western	Sekondi Takoradi	Morning Glory Street	0.46
1578	Western	Sekondi Takoradi	Mpeasem Road	1.46
1579	Western	Sekondi Takoradi	Essikado Main Road	0.90
1580	Western	Sekondi Takoradi	Essipon Roads (Continuation)	0.82
1581	Western	Sekondi Takoradi	Anchovy Street Beach Road Takoradi	0.30
1582	Western	Sekondi Takoradi	Poase Road (Continuation)	0.45
1583	Western	Sekondi Takoradi	Others	1.33
1584	Western	Sekondi Takoradi	Chapel Hill Roads	2.51
1585	Western	Sekondi Takoradi	Ahenfie Roads	2.10
1586	Western	Sekondi Takoradi	Kokompe Area Roads	2.01
1587	Western	Sekondi Takoradi	New Takoradi Road	0.63
1588	Western	Sekondi Takoradi	Assaeke Whindo Road	2.13

NO.	REGION	MUNICIPALITY	ROAD NAME	LENGTH (KM)
1589	Western	Sekondi Takoradi	West Tanokrom Area Roads	1.11
1590	Western	Sekondi Takoradi	Nkontompo Roads	1.10
1591	Western	STMA	Asakae-Whindo Road	2.13
1592	Western	STMA	China Food Avenue	0.62
1593	Western	STMA	Nana Abaka Street	0.20
1594	Western	STMA	Aidoo Lane/Celebrety Avenue	0.19
1595	Western	STMA	Aidoo Ln/Celebrity Avenue	0.09
1596	Western	STMA	Nkotompo Main Road	0.40
1597	Western	STMA	Nkotompo Rhs Link	0.44
1598	Western	STMA	Rhs Link To Rhs Link Nkotompo	0.27
1599	Western	STMA	Sports Club	0.18
1600	Western	STMA	Sports Club Lhs	0.03
1601	Western	STMA	Sports Club Rhs	0.03
1602	Western	STMA	Services Rd To Atlantic Rd	0.02
1603	Western	STMA	Services Rd To Atlantic Rd Link	0.03

NO.	REGION	MUNICIPALITY	ROAD NAME	LENGTH (KM)
1604	Western	STMA	Ayeh Kumi St	0.50
1605	Western	STMA	Bosomtwe Sam Street	0.26
1606	Western	STMA	Façade Avenue/Airbrake	0.24
1607	Western	STMA	Blast Pipe	0.24
1608	Western	STMA	Spillway Ln	0.09
1609	Western	STMA	Façade/ Airbrake	0.08
1610	Western	STMA	Sen Ghelly Avenue	0.86
1611	Western	STMA	Air Force Base(Road A)	0.89
1612	Western	STMA	Air Force Base(Road B)	0.20
1613	Western	STMA	Air Force Base(Road C)	0.23
1614	Western	STMA	Air Force Base(Road D)	0.10
1615	Western	STMA	Air Force Base(Road E)	0.08
1616	Western	STMA	Air Force Base(Road F)	0.21
1617	Western	STMA	Sandy Bay Crescent	0.73
1618	Western	STMA	Paa Lorgorzor Ave/Barbel St	0.25

NO.	REGION	MUNICIPALITY	ROAD NAME	LENGTH (KM)
1619	Western	STMA	Barbel Street	0.20
1620	Western	STMA	Central Police Quarters(Parade Square)	0.07
1621	Western	STMA	Central Police Quarters(Access Road 2)	0.06
1622	Western	STMA	Central Police Quarters(Access Road 1)	0.03
1623	Western	STMA	Central Police Quarters(Frontage)	0.02
1624	Western	STMA	Adiembra Fie Road	1.17
1625	Western	STMA	K.Teming Amoako Ln	0.20
1626	Western	STMA	Frederick Ave	0.12
1627	Western	STMA	Osam Pinanko Street	0.55
1628	Western	STMA	Kow Gyanten Road	0.19
1629	Western	STMA	Opia Mensah Street	0.05
1630	Western	STMA	Egya Ninsin Loop	0.11
1631	Western	STMA	Ssnit Rd/Anaji Rd	0.45
1632	Western	STMA	Access Road Lhs(Ssnit Road)	.0.116
1633	Western	STMA	Isaac Afful Lane	0.05

NO.	REGION	MUNICIPALITY	ROAD NAME	LENGTH (KM)
1634	Western	STMA	Anaji Hills Ave Lhs	0.12
1635	Western	STMA	A.Amponsah Street	0.20
1636	Western	STMA	Hweloi Ansah Ave	0.02
1637	Western	STMA	Columbia Ave	0.29
1638	Western	STMA	O.J Collinson Street	0.14
1639	Western	STMA	Railway Quarters Road	0.07
1640	Western	STMA	Ferguson Street	0.13
1641	Western	STMA	K. Appiah Street	0.12
1642	Western	STMA	C.M Cann Street	0.12
1643	Western	Effia Kwesimintim	Mt. Zion Road	2.50
1644	Western	Effia Kwesimintim	Eric Warden St	0.35
1645	Western	Effia Kwesimintim	Erasmus Sowah Ave	0.87
1646	Western	Effia Kwesimintim	Latter Rain Road	0.38
1647	Western	Effia Kwesimintim	Adietem Mpatado Road	2.60
1648	Western	Effia Kwesimintim	Race Course Road	1.90

NO.	REGION	MUNICIPALITY	ROAD NAME	LENGTH (KM)
1649	Western	Effia Kwesimintim	Daffodil Street	0.25
1650	Western	Effia Kwesimintim	Dupaul Road	1.50
1651	Western	Effia Kwesimintim	Apremdo Road	0.56
1652	Western	Effia Kwesimintim	Davis Street	0.86
1653	Western	Effia Kwesimintim	Ghacem Avenue	0.43
1654	Western	Effia Kwesimintim	Timbod Street	0.28
1655	Western	Effia Kwesimintim	Patience Larkai St.	0.14
1656	Western	Effia Kwesimintim	Quashigah Avenue	0.21
1657	Western	Effia Kwesimintim	Abbatoir Roads	2.43
1658	Western	STMA	Effia Nkwanta Regional Hospital	0.36
1659	Western	STMA	Rose Hart (Ecg Regional Office)	0.37
1660	Western	STMA	W. Parker Cresent (No. 2)	0.37
1661	Western	STMA	Akoto Street	0.36
1662	Western	STMA	Apaho Street (Timber Bar)	0.09
1663	Western	STMA	I. K. Kumah Street	0.30

MINISTRY OF ROADS AND HIGHWAYS				
REGIONAL BREAKDOWN OF COMPLETED ASPHALTIC OVERLAYS (2017 - 2022)				

NO.	REGION	MUNICIPALITY	ROAD NAME	LENGTH (KM)
1664	Western	STMA	Justmoh Avenue	0.13
1665	Western	STMA	A. Y. Bediako Lane	0.12
1666	Western	STMA	Takoradi Hospital Roads	0.30
1667	Western	Effia Kwesimintsim	Abbatoir Road	1.04
1668	Western	Effia Kwesimintsim	Abbatoir Link 1	0.97
1669	Western	Effia Kwesimintsim	Abbatoir Link 2	0.42
1670	Western	Effia Kwesimintsim	Adientem-Mpatado	0.90
1671	Western	STMA	Barbedos Street	0.20
	Western Total			69.98

WESTERN NORTH REGION



Page 228 of 231

CONSTRUCTION OF BENCHEMA BARRIER - ADJOAFUA





MINISTRY OF ROADS & HIGHWAYS

DETAILS OF COMPLETED PROJECTS BY REGIONS (JANUARY 2017 - DECEMBER 2022)

REGION/ACTIVITY	LENGTH (KM)	
Western North	340.60	
Construction	32.80	
Gravelling/Regravelling	306.00	
Rehabilitation	1.80	

#	REGION	AGENCY	ACTIVITY	PROJECT DESCRIPTION	LENGTH (KM)	STATUS
395	Western North	GHA	Construction	Construction of Benchema Barrier - Adjoafua (Km 0 – 38)	32.80	Substantially Completed
396	Western North	Various	Gravelling/Regravelling	Various	306.00	Completed
397	Western North	DFR	Rehabilitation	Sefwi Bekwai – Sukusuku F/R (0.9Km) Ph 1 &2	1.80	Completed
	Western North Total				340.60	